APPENDIX 10

Noise & Vibration Management Plan Thornlie-Cockburn Link Transport Corridor Rail Operations (SLR Consulting, 2018b)



Noise and Vibration Management Plan Thornlie-Cockburn Link Transport Corridor Rail Operations Report Number 675.10409.00100-R02-R2 1 November 2018 Public Transport Authority PO Box 8125 PERTH BUSINESS CENTRE WA 6849

Version: v4.0

Noise and Vibration Management Plan

Thornlie-Cockburn Link Transport Corridor Rail Operations

PREPARED BY:

SLR Consulting Australia Pty Ltd ABN 29 001 584 612 Ground Floor, 503 Murray Street Perth WA 6000 Australia

+61 8 9422 5900 +61 8 9422 5901 perth@slrconsulting.com www.slrconsulting.com

> This report has been prepared by SLR Consulting Australia Pty Ltd with all reasonable skill, care and diligence, and taking account of the timescale and resources allocated to it by agreement with the Client. Information reported herein is based on the interpretation of data collected, which has been accepted in good faith as being accurate and valid.

This report is for the exclusive use of Public Transport Authority. No warranties or guarantees are expressed or should be inferred by any third parties. This report may not be relied upon by other parties without written consent from SLR.

> SLR disclaims any responsibility to the Client and others in respect of any matters outside the agreed scope of the work.

DOCUMENT CONTROL

Reference	Status	Date	Prepared	Checked	Authorised
675.10409.00100-R02	v4.0	01 November 2018	Luke Zoontjens	Binghui Li	Luke Zoontjens
675.10409.00100-R02	v3.0	16 April 2018	Luke Zoontjens	Binghui Li	Luke Zoontjens
675.10409.00100-R02	v2.0	26 February 2018	Luke Zoontjens	Binghui Li	Luke Zoontjens
675.10409.00100-R02	v1.0	02 February 2018	Miguel de la Mata	Luke Zoontjens	Luke Zoontjens

EXECUTIVE SUMMARY

The Thornlie-Cockburn Link consists of the construction of two passenger railway tracks between Thornlie Station and Cockburn Central Station, and realignment of an existing freight line rail.

This Noise and Vibration Management Plan documents commitments from the Public Transport Authority in regards to the management of airborne noise, ground-borne vibration and ground-borne noise arising from the operation of the new railway infrastructure.

The key commitments in this regard are:

- a. a series of noise walls between 2.4 and 4.0 m height limit subject to
 - detailed design considerations such as detailed land surveys, changes in design speed profiles and any changes to the 3D alignment;
 - · changes in trackform or source noise emission levels;
 - suitability of wall locations in terms of operational impact, construction access etc.;
 - additional / updated data that may be obtained to improve certainty in source emission levels;
 and
 - stakeholder feedback / community consultation, to resolve potential issues such as visual / shading impacts, maintenance, safety (sight lines), structural considerations with existing underground services.
- b. an extent of resilient anti-vibration ballast matting will be constructed under both new passenger and relocated freight tracks, subject to
 - detailed design considerations such as detailed land surveys, geotechnical studies, changes in design speed profiles and any changes to the 3D alignment; and
 - · changes in trackform or source vibration emission levels.

Additional management measures defined in this Plan include a complaint handling procedure, noise and vibration monitoring and corrective actions where project criteria are not achieved.

Table of Contents

1	INTF	RODUCTION	5
	1.1	Overview	5
	1.2	Acoustic terminology	5
2	PRC	JECT DESCRIPTION	8
	2.1	Site locality	8
	2.2	Key acoustic considerations	8
	2.3	Operational profile	10
3	NOIS	SE AND VIBRATION CRITERIA	11
	3.1	Regulatory framework	11
	3.2	Airborne noise	12
	3.3	Ground-borne vibration and secondary effects	13
4	ASS	ESSMENT METHODOLGY	15
5	MITI	GATION MEASURES	16
	5.1	Airborne noise controls	16
	5.2	Vibration mitigation	18
	5.3	Track maintenance	18
6	CON	IPLIANCE MONITORING	19
	6.1	Baseline noise and vibration	19
	6.2	Methodology	19
	6.3	Post commissioning verification	20
7	CON	MPLAINT MANAGEMENT PROCEDURE	22
	7.1	Administrative procedures	22
	7.2	Investigation	22
	7.3	Community engagement	22
8	REV	IEW	23
9	REF	ERENCES	24
Α	ASS	ESSMENT SUMMARY OF RAIL NOISE AND VIBRATION GROUND-BORNE VIBRA	ATION
В	PRE	DICTED NOISE LEVELS, UNTREATED (PASSENGER & FREIGHT)	
С	PRE	DICTED GROUND-BORNE VIBRATION AND NOISE, UNTREATED	
D	REC	OMMENDED EXTENT OF NOISE AND VIBRATION CONTROLS (INDICATIVE)	

1 INTRODUCTION

1.1 Overview

The Thornlie-Cockburn Link (TCL) project forms part of the State Government's METRONET program. The TCL will connect existing passenger railway services from Thornlie Station on the Armadale railway to Cockburn Central Station on the Rockingham (Mandurah) railway line.

This Noise and Vibration Management Plan (NVMP) applies to operations of the passenger rail main lines between Beckenham Station and Cockburn Central Station, in accordance with *State Planning Policy 5.4 Road and Rail Transport Noise and Freight Considerations in Land Use Planning* (SPP5.4).

A noise and vibration assessment of the TCL conducted by SLR¹ (herein referred as the 'Assessment Report') has been the basis for the preparation of this NVMP. Details from the assessment, methodology and results have been summarised in **Appendix A**.

This Plan details relevant operational noise and vibration criteria and the mitigation measures to be implemented to achieve these criteria, where reasonable and practicable to do so. This plan also includes monitoring and response actions should there be complaints or adverse comment to excessive noise and/or vibration.

The Plan has been structured as follows:

- **Section 2** provides a description of the new infrastructure and the operational noise and vibration aspects addressed by this Plan.
- **Section 3** details the assessment criteria and guidelines that have been adopted for the management of noise and vibration impacts.
- **Section 4** summarises the basis of the Assessment Report including the locations of noise and vibration sensitive receptors.
- **Section 5** identifies reasonable and practicable measures for mitigating airborne noise and vibration from train passbys.
- Section 6 details the noise and vibration monitoring methodology.
- **Section 7** provides the complaint management procedure.
- Section 8 provides the documentation referenced in the preparation of this Plan.

A summary of the Assessment Report and the predicted airborne noise, ground vibration and ground-borne noise is provided in **Appendix A**.

1.2 Acoustic terminology

Terms considered important to understanding the technical noise and vibration aspects relating to this Plan are defined below.

1.2.1 Airborne noise

The term 'noise' is defined as unwanted sound but is commonly used when discussing all sound within our environment. In this report the term 'noise' refers to all sound pressure levels irrespective of whether it would be defined as 'unwanted'.

¹ Thornlie-Cockburn Link, Noise and Vibration Assessment, SLR Report No. 675.10409.00100-R01.

The most common form of noise experienced by people is termed 'airborne noise', indicating that it propagates between the source and receptor primarily through the air.

Noise levels are measured and assessed in terms of decibels (dB). When assessing impacts to people noise levels are filtered (weighted) to the normal human response to loudness perceived by the ear. This is referenced as the A-weighted scale and is denoted with a subscript A.

For railways, airborne noise emissions are caused by the rolling contact of the wheels on the rails, the train engines and discrete events such as braking noise, curve squeal or impact noise from rail discontinuities such as turnouts, crossovers, joints or rail defects which can increase the level of wheel-rail noise.

It is noteworthy that even under ideal conditions with "smooth" rail and wheels, noise would occur as a result of the elastic deformation at the rolling contact point and due to the finite residual roughness of typical wheel and rail running surfaces.

Other sources of airborne noise, such as idling engines or air-conditioning plant and air compressors, are generally insignificant when compared to the noise from the train passbys.

The primary noise metrics used to describe transport noise emissions in this Plan are:

LAeq the 'energy average noise level' evaluated over a defined time period. The L_{Aeq} can be likened to a noise dose representing the cumulative effects of all the noise events

occurring in the relevant time period. Sound levels are here expressed in dB re 20

μPa.

LAmax the maximum LAeq value measured during each train passby using a time interval of

one second.

The subscript "A" in the above terms indicates that the noise levels are filtered to match normal human hearing characteristics (i.e. A-weighted).

1.2.2 Vibration

Railway vibration is generated by dynamic forces at the wheel-rail interface and will occur to some degree, even with smooth wheel and rail contact surfaces (due to the moving loads, finite roughness of the surfaces and elastic deformation). Significantly higher vibration levels can occur due to design and/or maintenance factors such as rail and wheel surface irregularities (e.g. rail corrugation, wheel out of roundness) and discontinuities (e.g. joints or defects).

This vibration propagates via the sleepers or rail mounts into the ground or track support structure. It then propagates through the ground into buildings, and is then felt as perceptible vibration (or audible noise, see **Section 1.2.3**) by the occupants of buildings.

The thresholds of perceptible vibration are much lower than the levels of vibration likely to cause cosmetic damage to buildings and structures. In most cases where ground vibration levels are within levels to avoid impacts to human comfort (disturbance) structural impacts to buildings and structures will be prevented.

The primary metric used to describe ground-borne vibration from train passbys is as follows:

 L_{Vmax}

the "Maximum Vibration Level" occurring during a train passby event. This is normally defined as the maximum root-mean-square (RMS) vibration level during the train passby averaged over a one second interval. The vibration level is here expressed in dB re 10^{-9} m/s.

Use of the L_{Vmax} vibration level is advantageous as it allows the variation in individual train passby events to be examined. The L_{Vmax} metric can also be compared directly with human response curves to determine whether the train passby vibration levels are likely to be perceived by building occupants.

1.2.3 Ground-borne noise

Railway generated vibration entering a building causes the walls and floors to vibrate and radiate noise (commonly termed "ground-borne noise" or "regenerated noise" where audible), often with a low frequency 'rumbling' characteristic.

Although ground-borne noise may be produced it does not necessarily indicate that it is noticeable. In many cases, the noise may pass unnoticed due to the "masking" effect of concurrent airborne noise from trains and other nearby activities.

The metric applied in the prediction and assessment of ground-borne noise from transport projects is:

L_{Amax} the A-weighted maximum noise level occurring during a pass-by noise event (measured using the 'slow' response setting on a sound level meter).

2 PROJECT DESCRIPTION

2.1 Site locality

Figure 1 indicates the extent of the TCL passenger rail extension between Beckenham and Cockburn Central rail stations, via existing rail transport corridors. The upgrades that form the TCL development

- the 3km duplication of the existing single passenger track from Beckenham Junction to Thornlie Station.
- Construction of two new passenger tracks to Cockburn Central Station.
- Realignment of the existing freight lines to accommodate the new passenger lines within the existing rail corridor. This will result in the freight railway being moved approximately 10m northwest, away from the majority of residential areas and closer to industrial and public open space land uses.

The TCL transport infrastructure addressed by this Plan is located within the rail corridor for the Thornlie Line and existing freight Line, which crosses Beckenham, Thornlie, Canning Vale, Leeming, Jandakot, South Lake and Cockburn Central. The TCL includes the development of new stations at Nicholson Road and Ranford Road.

The existing and future tracks will be ballasted track on concrete sleepers and may require new turnouts to enable trains to access the duplicated tracks and the stow roads.

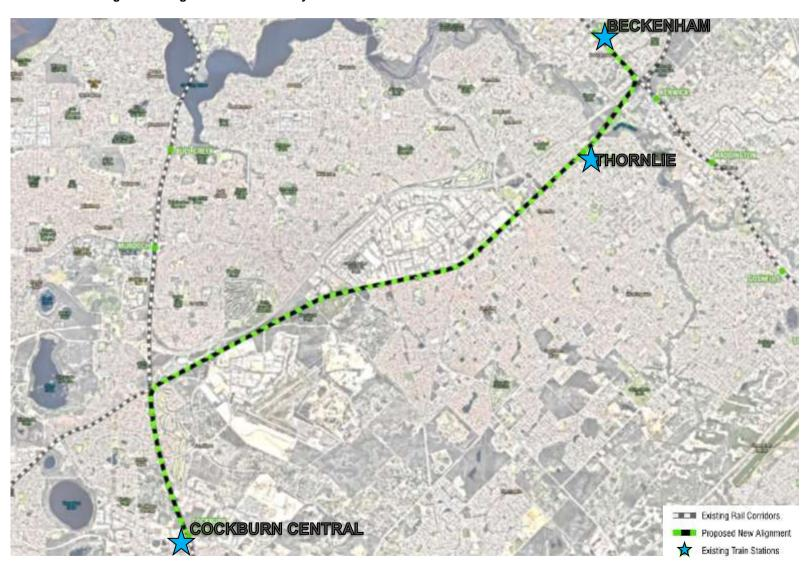
2.2 **Key acoustic considerations**

Key elements considered within this NVMP are comprised of the following:

- Airborne noise. This refers to all noise generated within the railway corridor from the movement of trains that arrives at nearby properties via air pathways.
- Ground-borne vibration (GBV). Due to the close proximity to the residential properties along the existing freight rail corridor, potential vibration related comfort disturbance could be from both the proposed passenger rail traffic and the existing freight rail traffic. Historically there have been a number of complaints from residents in regards to vibration disturbance from the existing freight rail traffic. As a result, the PTA has carried out a number of investigations in response to the complaints.
- Regenerated/ground-borne noise and low frequency noise. Regenerated noise or groundborne noise (GBN) and low frequency noise are now widely recognised noise problems, and are commonly perceived as vibration due to the low frequency characteristics. Although these elements are not clearly specified within the current state policy framework in Western Australia. there are well developed applicable criteria that have been used in some other states in Australia and some countries in the world. The Department of Water and Environmental Regulation (DWER) has undertaken significant investigations in these issues to address complaints about freight train disturbance near Canning Vale².
- Existing noise and vibration environment. To assess the level of impact in relation to noise and vibration impacts as a result of the TCL, the existing environment has been characterised by undertaking site monitoring along the extension route and reviewing available data collected in previous surveys.

² DER Report, Canning Vale Rail Noise and Vibration Monitoring, Stage I, Jun 2009, Report No. EN 01/09; Stage II, Dec 2011, Report No. EN 01/11.

Figure 1 Annotated aerial image indicating site context / locality



2.3 Operational profile

The train numbers modelled in the Assessment Report for existing and future rail traffic are detailed in **Table 1**.

Table 1 Modelled Future Rail Volumes for Existing Freight and Proposed Passenger Lines

Lines	Normal Serv Down Direc	Modelled Speed	Basis			
	Total (24 hours)	Day (6.00 am – 10.00 pm)	Night (10.00 pm – 6.00 am)	Limit, km/h		
Existing Freight Lines (for model calibration)	24	18	6	70 UP 50 DN	Future scenario at	
Future Freight Lines	24	18	6	80	year 2021	
Proposed TCL >>>	128	112	16	80	2017	
Rockingham (Mandurah) Lines	128	112	16	100	timetables	
Armadale Lines (continuation)	144	126	18	80	-	

For rail operations, the modelled scenarios for concurrent rail operations included both the dual gauge and passenger main lines with rail traffic data for the relevant assessed scenarios as provided by the PTA as detailed in the table above. Stowed / parked trains were not considered.

Consideration of the estimated increase in noise levels due to rail traffic growth (estimated 20 years in the future) in accordance with SPP5.4 policy was captured within the modelled operational profile.

3 NOISE AND VIBRATION CRITERIA

3.1 Regulatory framework

In terms of state environmental noise policy, trains are generally exempted under Regulation 3 of the current *Environmental Protection (Noise) Regulations 1997* to the *Environmental Protection Act 1986*.

In terms of state planning policy, State Planning Policy 5.4 Road and Rail Transport Noise and Freight Considerations in Land Use Planning (SPP5.4, the Policy) is applicable. Whilst SPP5.4 is currently under review, criteria have been set using the current versions of the Policy and its associated guidelines as gazetted in 2009 and 2014 respectively.

SPP5.4 denotes the objectives of the Policy are achieved where noise levels do not exceed the Noise Target and/or Noise Limits presented in Table 2.

Table 2 SPP5.4 outdoor criteria

Time of day	Noise Target	Noise Limit	
Day (6.00 am to 10.00 pm)	L _{Aeq} 55 dB	L _{Aeq} 60 dB	
Night-time (10.00 pm to 6.00 am)	L _{Aeq} 50 dB	L _{Aeq} 55 dB	

The TCL involves realignment and duplication of rail within an existing rail corridor and is therefore considered to be a major rail redevelopment and not a new rail infrastructure project. Therefore, the criteria listed in the above table are not enforceable under the Policy. However, SPP5.4 states that practicable noise management and mitigation measures should be considered in accordance with the policy, having regard to:

- existing transport noise levels,
- the likely changes in noise emissions resulting from the proposal, and
- the nature and scale of the works and the potential for noise amelioration.

The Noise Targets specified in the Policy are here considered trigger levels which if exceeded, require consideration of mitigation measures.

Reducing railway noise emissions to meet these trigger levels is considered aspirational and may not be reasonable and practicable for the TCL, due to the following:

- It is unreasonable to significantly modify the existing freight line alignment and the surrounding land usage planning (predating SPP5.4) which removes options in regards to distance separation and vertical alignment;
- Freight train noise emissions are not licensed in Western Australia and likely outside the reasonable control of the proponent; and
- The trigger levels are not sensitive to existing freight traffic: in similar contexts such as the NSW RING, a 3 dB increase 'trigger' is often used (e.g. "Where the development increases existing levels by 3dB or more ...") to acknowledge limitations in achieving the original criteria.

Here, 'Practicable noise management' means that if the Noise Limit is exceeded, the treatments implemented are reasonable and practicable as per Section 5.8 of the Policy (emphasis added):

It is recognised that in a number of instances it may not be reasonable and practicable to meet the Noise Target criteria. Where transport noise is above the target level, measures are expected to be implemented that best balance reasonable and practicable considerations, such as noise benefit, cost, feasibility, community preferences, amenity impacts, safety, security and conflict with other planning and transport policies. In these cases the community should also be consulted to assist in identifying best overall solutions.

[...]

It is further acknowledged that there may also be situations in which the Noise Limit cannot practicably be achieved, **especially in the case of major redevelopment of existing transport infrastructure**. Similarly, it may not be practicable to achieve acceptable indoor noise levels if the new development is located very close to the transport corridor. In these situations the primary focus should be on achieving the lowest level of noise, with other reasonable and practicable considerations being secondary to this objective.

The Implementation Guidelines for SPP5.4 provide further advice on the considerations for determining what is reasonable and practicable. Specifically to transport noise, these include the noise reduction benefit provided by the mitigation and the number of people protected.

Although SPP5.4 has limited guidance on vibration and its secondary effects and does not set objective limits, reference is made to interstate and international guidance, and historical targets on recent major rail projects in Perth such as the Forrestfield Airport Link.

The subsections below outline the adopted assessment criteria for airborne rail noise, ground-borne noise and ground-borne vibration. Additional background discussion of the following is provided in the Assessment Report.

3.2 Airborne noise

Table 3 below outlines the project criteria in regards to airborne noise.

Table 3 Project rail operations noise criteria

Criterion³ **Parameter** Value **Basis** Rail Operations -Noise levels from rail operations will be managed as low as is reasonably demonstrated SPP5.4 Noise Generally practicable. Noise mitigation must be considered where the noise level is at or above the Rail Operations - $L_{\text{Aeq,day}} \, 55 \; dB$ SPP5.4, Airborne Noise prescribed Rail Operations - Airborne Noise Trigger Level at an external L_{Aeq,night} 50 dB (L_{Amax} -Trigger Level distance of 1 metre from a suitably representative building facade with a noise Industry best L_{Amax} 75 dB sensitive use located on noise sensitive premises and 1.5m above ground, practice) with L_{Amax} applicable to the 95th percentile train passby event.

⁻

³ Airborne noise criteria are referenced to 20 microPascals (dB re 20μPa). Vibration criteria are referenced to 1nm/s (dB re 1nm/s), use the subscript 'v' and are assessed on the basis of 1 second root mean square (RMS) values.

Parameter	Criterion ³	Value	Basis
Rail Operations – Airborne Noise Design Level	Noise mitigation must be provided where the combined noise level resulting from the proposal and existing rail operations is both	demonstrated	Table 2
Design Level	 above the Rail Operations – Airborne Noise Trigger Level by more than 5 dB, and 		
	 above the L_{Aeq,day} or L_{Aeq,night} noise level that would result from operation of existing rail infrastructure prior to the proposal. 		
	at an external distance of 1 metre from a suitably representative building facade with a noise sensitive use located on noise sensitive premises and 1.5m above ground, with L _{Amax} applicable to the 95 th percentile train passby event.		

In this table, there are several key noise measures, being:

- the Rail Operations Airborne Noise Trigger Level ("Trigger Level"), for which noise mitigation must be considered; and
- the Rail Operations Airborne Noise Design Level ("Design Level"), which is here set as the higher of
 - · that modelled as existing; and
 - the Trigger Level plus a 5 dB margin.

Cumulative levels as a result of the TCL are proposed be designed to the Design Level.

In this NVMP, reference is also made to a 'Default Design Level' which is similar to the Design Level which is 5dB above the trigger level, but does not take into account existing levels. Given Table 3 above, it represents a position where further noise mitigation may not be required. For $L_{\text{Aeq,day}}$ and $L_{\text{Aeq,night}}$ values, the Default Design Level aligns to the 'Noise Limits' described in SPP5.4 which are here considered non-mandatory. An additional objective in the consideration of mitigation measures is for final noise and vibration levels resulting from the TCL not to exceed the relevant levels modelled for the existing scenario.

The desired outcome is a mitigation solution that achieves the lowest reasonable and practicable level of noise without unacceptable or significant consequences to the considerations described in Section 5.8 of SPP5.4 (reproduced above).

3.3 Ground-borne vibration and secondary effects

Table 4 presents vibration trigger levels that are intended to apply to existing buildings and any future buildings that have Development Approval at the time of the TCL procurement contract, including future residential buildings, hotels and overnight accommodations along or adjacent to the route.

Where these levels are exceeded, the project will consider the use of reasonable and practicable controls.

In WA, assessment of vibration impacts on human comfort has historically been carried out based on Australian Standard AS 2670.2-1990. Previous technical studies of the area and typical complaints around ground borne ('regenerated') noise (GBN) indicate it is also a risk factor, and a trigger level is proposed to consider further mitigation in each instance.

Table 4 Project rail operations vibration trigger levels

Parameter	Criterion ⁴	Value	Basis
Rail Operations – Design Level	Vibration levels from rail operations will be managed as low as is reasonably practicable.	demonstrated	Industry best practice
Rail Operations Building Vibration Trigger Level	Mitigation of vibration via ground or structural pathways must be con- Rail Operations Building Vibration Trigger Level is exceeded as appl passby event measured at a reasonably representative location of th appropriate use of frequency weightings from ISO 2631.1:1997 ⁵ as a 2631.2:2014 ⁶ .	icable to the 95th percentile train e building occupancy, with	AS2670.2:1990 ISO2631, Perth City Link CBD ASHRAE ⁷ quidelines
	Medical clinical treatment, surgery or recovery areas, or facilities operating precision equipment	Curve 1 (L _{v,RMS,1s} 100dB)	_ galdollilloo
	Residential and hotel accommodation	Curve 2 (L _{v,RMS,1s} 106dB)	-
	Commercial premises, Public buildings, Churches and community centres and the like	Curve 4 (L _{v,RMS,1s} 112dB)	-
	Light and general industrial buildings	Curve 8 (L _{v,RMS,1s} 118dB)	-
Rail Operations Regenerated Noise/GBN	Mitigation of vibration via ground or structural pathways must be con- Operations Regenerated Noise Trigger Level is exceeded as applica passby event and measured at centre of reasonably representative in usage.	ble to the 95th percentile train	NSWRING DWER comments received
Trigger Level	Residential and hotel accommodation, 10pm to 6am	L _{ASmax} 40dB	-
	Residential and hotel accommodation, 6am to 10pm	_	
	Commercial buildings, Public buildings, Churches and community centres and the like	L _{ASmax} 45dB	-
	Retail and point of sale areas, Occupiable light and general industrial buildings	L _{ASmax} 50dB	-

⁴ Airborne noise criteria are referenced to 20 microPascals (dB re 20μPa). Vibration criteria are referenced to 1nm/s (dB re

¹nm/s), use the subscript 'v' and are assessed on the basis of 1 second root mean square (RMS) values.

5 ISO 2631-1:1997 Mechanical vibration and shock - Evaluation of human exposure to whole-body vibration - Part 1: General requirements.

AS ISO 2631.2:2014 Mechanical vibration and shock - Evaluation of human exposure to whole-body vibration - Vibration in

buildings (1 Hz to 80 Hz).

⁷ American Society of Heating, Refrigerating and Air-Conditioning Engineers, Inc (ASHRAE), 2011 ASHRAE Handbook -Heating, Ventilating, and Air-Conditioning APPLICATIONS - SI Edition, Atlanta GA http://www.ashrae.org

4 ASSESSMENT METHODOLGY

All residential properties and land uses adjacent to the rail corridor have been identified as potential noise-sensitive receptors; these were identified on the basis of aerial imagery surveys and supplied cadastral data from Landgate.

- Airborne noise receivers for all residential dwellings are represented by a point 1.5 m above ground level and 1 m away from their mostly exposed habitable façades, in accordance with SPP5.4.
- Vibration receivers are represented by the closest ground level point on the building exterior to the rail alignments.

Specifically, a total of 707 sensitive receptors have been identified including the first row (nearest) residential, commercial and industrial dwellings immediately adjacent to the rail corridor. Where the noise and vibration levels achieve the design criteria at the first row receptors, the criteria will generally also be achieved at all receptors at a greater distance from the rail corridor where received noise and vibration levels would be lower.

Furthermore, the noise criteria in **Section 3** would also manage amenity impacts at the non-residential (commercial) land-uses adjacent to the rail corridor.

Refer to the Assessment Report for further detail on the methodology and assumptions used to inform this plan.

5 MITIGATION MEASURES

Based on the assessment of airborne noise levels as summarised in **Appendix A**, the following mitigation measures are proposed to be implemented to achieve the assessment criteria as far as is practicable to do so.

It should also be note that the mitigation measures proposed so far are based on relevant noise and vibration assessment during the concept design stage of the project. These mitigation measures are to be reviewed and further refined during the detailed design stage of the project. As noted below, the final extent of each control is also subject to other factors such as visual impact, community consultation and detailed engineering design.

5.1 Airborne noise controls

The below sections describe the extent of proposed airborne noise controls available to the project.

The final extent of airborne noise controls will be developed as part of the detailed design and procurement process.

5.1.1 Rail noise barriers

Based on community workshops undertaken in December 2017 to identify key concerns and subject to acknowledged limitations and other considerations such as visual amenity, constructability, and reasonable cost, rail noise barriers are proposed with heights⁸, locations and extents as shown in **Table 5** below, subject to

- detailed design considerations such as detailed land surveys, changes in design speed profiles and any changes to the 3D alignment;
- additional / updated data that may be obtained to improve certainty in source emission levels;
- changes in trackform or source noise emission levels;
- suitability of wall locations in terms of operational impact, construction access etc.; and
- stakeholder feedback / community consultation, to resolve potential issues such as visual / shading impacts, maintenance, safety (sight lines), structural considerations with existing underground services.

Table 5 Proposed noise wall extent

Location

Length, m Design Level height, m (Note 1)

Adjacent to western Portal at Kwinana Freeway

Length, m Recommended Design Level height, m (Note 1)

A long section of the existing property fences adjacent to the western portal needs to be upgraded.

⁸ All heights here defined relative residual ground level based on the information detailed in the assessment report.

#	Location	Length, m	Recommended Design Level height, m (Note ¹)	Comments
2	Adjacent to Lakes Way and Clements Place	1,070	4.0	New barrier likely required for control of noise levels at properties along Lakes Way and Clements Place.
3	Fairfield Garden to Hughes Street	2,450	4.0	Preferred as an item within the rail reserve than as upgrades to all existing boundary walls.
4	Nyandi Court to Elliot Place	865	4.0	-
5	Elliot Place to Kidman Court	980	4.0	The existing property fences between Elliot Place and Kidman Court need to be upgraded to an absorptive noise barrier with increased height.
6	Cameron Street to Lyrebird Way	1,240	4.0	Absorptive noise barrier needed
7	O'Dell Street	480	4.0	Absorptive noise barrier needed
8	Southdown Place	330	4.0	Absorptive noise barrier needed
9	Adjacent to eastern Portal at Burham Road	250	4.0	-
10	Corriedale Place	80	2.4	Existing walls may be retained, subject
11	Albany Hwy to Sevenoaks	420	2.4	to detailed design and surveys.
12	Railway Pde	863	2.4	_
	Total >>>	9,503	-	-

Note 1 Considered compliant with Design Level outlined in **Table 3** on the basis of the Assessment Report.

Predicted noise levels are presented in **Appendix B**. The indicative extent and locations of these walls are illustrated in **Appendix D**. In this table, the heights are recommended for compliance with the Design Level in **Table 3** on the basis of the Assessment Report; however this is subject to further design refinement and approval.

Note from **Table 5** that railway facing surfaces of noise barriers in some selected locations are proposed to have engineered sound absorptive finishes to improve performance instead of increased heights (and therefore visual impact). Such sound absorptive finishes are modelled to have a minimum weighted performance co-efficient of α_w 0.70 (Class C or better) when installed and rated to AS ISO 11654.

Each noise barrier is proposed to be constructed as follows subject to detailed design considerations:

- Each barrier is to have a weighted sound reduction index (R_w) of not less than 20 dB as defined by ISO 717.1. This assumes the barrier performance is at least 10 dB greater than that due to diffraction around its edges.
- The barriers will form a continuous solid façade with no gaps or openings. Any gaps are to be closed with an acoustic seal. The panels of the noise barriers are to be securely fixed and designed to minimise rattle and whistle under heavy wind gusts.
- They are built within the rail reserve and at a fixed offset distance from the closest rail track to allow passage of service and maintenance vehicles.

5.1.2 Rail web dampers

Rail web dampers were considered in the Assessment Report. However, noise walls are anticipated to provide the most significant reduction in airborne noise from both the passenger and freight railways, of the order of 5 to 10dB.

Given that passenger rail web dampers are likely to achieve a noise reduction of about 4 to 5 dB and the likely benefits of freight rail dampers have not yet been robustly demonstrated, it is proposed that rail web dampers be considered as a post operational option where practicable and monitoring indicates that project noise criteria have not been met.

5.2 Vibration mitigation

Based on the results presented in **Appendix C** (prior to mitigation), resilient ballast matting is proposed to be installed under selected portions of the passenger and freight lines as indicated in **Appendix D** to reduce vibration emissions. Ballast matting is effective at reducing the propagation of any ground-borne noise experienced within buildings.

These extents are proposed subject to

- detailed design considerations such as detailed land surveys, geotechnical studies, changes in design speed profiles and any changes to the 3D alignment;
- additional / updated data that may be obtained to improve certainty in source emission levels; and
- changes in trackform or source vibration emission levels.

5.3 Track maintenance

PTA/ARC will undertake rail maintenance to reasonably maintain the operational performance of the relevant railway infrastructure and reduce wear to trains. This will involve regular inspection of the rail condition and rail rectification / grinding to remove excessive roughness or corrugation which may develop over time.

6 COMPLIANCE MONITORING

Monitoring of future noise and vibration levels is proposed as per the following subsections to verify potential impacts and determine compliance with the criteria in **Section 3**.

6.1 Baseline noise and vibration

Noise and vibration measurements were conducted in 2017 as part of the Assessment Report. Six noise loggers and six vibration loggers were used at three monitoring sites along the rail corridor. The results of this initial survey were used to calibrate the 'Existing' assessment scenario. Therefore, the results of the 'Existing' modelling scenario in the assessment may serve as indicating the baseline for future comparison in lieu of field data obtained elsewhere.

6.2 Methodology

The following monitoring methodologies provide a recommended approach to the monitoring of airborne noise and ground vibration from future train operations. The methodology may need to be adjusted subject to the specific requirements of each monitoring event.

In accordance with SPP5.4, all monitoring will be conducted by a suitably qualified and experienced acoustic engineer or consultant.

The monitoring of airborne noise will be undertaken in accordance with the following Standards and guidelines where relevant:

- SPP5.4 guidelines.
- Sound levels meters and noise loggers shall be Class 1 certification as defined in Australian Standard AS IEC-61672.1-2004:
- Sound level meters or noise loggers must be calibrated before and after measurement periods using a calibrator, suitable for a Class 1 instrument, which complies to AS IEC-60942-2004.
- For monitoring ground vibration refer to Australian Standards; AS 2670, AS 2775 and International Standard ISO 14837-1.
- Monitoring guidelines for ground-borne noise from railways is contained in ISO 14837-1.

6.2.1 Airborne noise monitoring

Where feasible, the monitoring locations will be:

- Where the microphone is set at a height of 1.2 to 1.5 m above ground level.
- At 1 m from the most affected building façade adjacent to the rail corridor. Otherwise, the nearest
 accessible location to the building façade shall be utilised as the monitoring location to best
 determine the received noise level at the buildings.
- At reasonably representative positions of the receiver with any appropriate adjustments.
- Free from interference from extraneous sources such as road traffic or air-conditioning units.

The monitoring of airborne noise levels will require:

 Noise loggers shall be deployed at all locations to continuously monitor noise levels for one week period during standard operations.

- Noise levels to be monitored with the sound level meter and/or noise logger(s) on the 'Slow' response setting.
- Monitoring with sound level meter(s) will include measurement of one-third octave band noise levels to assist the analysis of noise characteristics.
- The LAeq, LAmax, LA1, LA10 and LA90 noise metrics are to be monitored at each location.
- When monitoring train passby events it is recommended that the 1-second sound pressure levels or 1-second LAeq levels are monitored to clearly isolate the contribution from each passby event.
- The monitored noise levels are to be reported in tabular format clearly identifying the time, date and location of each measurement.
- To assist the identification of rail passby events from the ambient noise environment, audio recordings may accompany the long-term noise monitoring subject to approval from residents.

6.2.2 Ground vibration monitoring

Due to the complex interactions with the local ground conditions and structures, it is preferential to monitor ground vibration levels at the receptor rather than an intervening location between the receptor and the rail corridor.

Vibration levels are to be monitored at the most affected façade(s) / room(s) of the buildings or reasonably representative equivalent position(s) with suitable adjustments.

6.3 Post commissioning verification

6.3.1 Airborne noise

- Within three months and again at 18 months of the commissioning of the TCL noise and vibration levels will be monitored to verify the project has achieved the Design Levels.
- Monitoring will be undertaken over a minimum period of seven days at each monitoring location.

At least ten (10) monitoring locations will be established at locations representative of the communities in Beckenham, Kenwick, Thornlie, Canning Vale and Jandakot. Subject to accessibility, monitoring is proposed to be undertaken at the following selected residential properties identified within the Assessment Report or their vicinity, in accordance with the methodology outlined in **Section 6.2.1**.

- 1. 404 to 484 Railway Pde, Beckenham.
- 2. 7 to 23 Burham Rd, Kenwick.
- 3. One property at 20 Southdown PI, Thornlie
- 4. 23 Elliot PI, Thornlie
- 5. Between 1 and 47 Nyandi Ct, Thornlie.
- 6. 35 Hughes St, Canning Vale
- 7. 18 Browallia CI, Canning Vale
- 8. 17 and 38 Park Ln, Canning Vale.
- 9. 99 Glen Iris Dr, Jandakot
- 10. 13 Lakes Way, Jandakot

Additional (or fewer) locations may be used depending on feedback from residents once operations have commenced.

6.3.2 Ground vibration

Ground vibration levels will be monitored at the same locations as the noise monitoring.

Vibration levels will be monitored in accordance with the methodology in **Section 6.2.2**, following the principles outlined in Section 7 of ISO 14837.1:2005, preferably on the nearest external foundation or lower external wall of a vibration sensitive building, or at a reasonably equivalent interim point of observation with appropriate adjustments.

6.3.3 Corrective action

Where the above monitoring determines that the criteria in **Section 3** are not achieved at commissioning, the steps to review and implement further reasonable and practicable mitigation will include:

- Identifying the locations where the criteria may be exceeded and to what degree.
- Confirming the noise reduction performance of the mitigation implemented.
- Quantifying the change in noise and/or vibration levels upon commissioning of the project.
- Determining the number of residents affected and severity profile.
- Identifying the key noise sources contributing to the exceedances.
- Undertaking a review of reasonable and practicable mitigation measures available to further reduce and control noise and/or vibration levels.
- Where reasonable and practicable to do so, implementing additional mitigation.

7 COMPLAINT MANAGEMENT PROCEDURE

Detailed below are the measures to be implemented in the event a complaint or adverse comment to airborne noise, ground vibration or ground-borne noise is received directly or indirectly by PTA.

7.1 Administrative procedures

Requests for information and complaints will be directed to the PTA's Infoline telephone number 13 62 13 or via the comments section on PTA's website www.pta.wa.gov.au/about-us/complaints-and-comments). All calls and emails will be logged and a response provided within 5 days of receipt.

7.2 Investigation

The PTA will investigate all noise and/or vibration complaints received by:

- Investigating the operations at the time of the complaint.
- Substantiated or widespread complaints will be investigated as follows:
 - An appropriate number of short-term measurements will be undertaken to accurately determine the cause of substantiated complaint/incidents and to determine how to rectify the situation.
 - · Review any unattended (logged) noise levels relevant to the complaint or incident.
 - Where appropriate, reviewing any immediate measures that could be implemented to address the nature of the complaint.
- File an incident report.
- Where appropriate, supply a response in writing within 10 working days of the complaint.

7.3 Community engagement

The PTA has initiated an extensive community engagement program, including the provision of information on likely noise and vibration impacts from the project via the METRONET website www.metronet.wa.gov.au

As required, information will be routinely updated to inform the community as the project commences construction and as the railway is commissioned. The PTA has also committed to consulting with residents regarding the heights, extents and aesthetics of the noise walls, once final railway design is complete.

Copies of monitoring reports, data or outcomes of complaint investigations may be made available to residents upon specific request where appropriate.

Report Number 675.10409.00100-R02 v4.0, 1 November 2018 Appendix A –

8 REVIEW

This Plan will be reviewed following finalisation of the TCL railway design. The final design will be used to verify the noise and vibration modelling within the Assessment Report and confirm the extents of noise walls and ballast matting to be installed. This Plan will also be reviewed following post operations noise and vibration monitoring.

9 REFERENCES

British Standard BS6472-2008: Evaluation of Human Exposure to Vibration in Buildings (1 Hz to 80 Hz).

British Standard BS7385-1993: Evaluation and Measurement for Vibrations in Buildings – Part 2 Guide to Damage Levels from Ground-Borne Vibration.

British Standards, 2009. BS5228.2.2009 Code of practice for noise and vibration control on construction and open sites Part 2: Vibration.

Federal Transit Administration (FTA) (2006). Transit Noise and Vibration Impact Assessment. Washington DC: Department of Transport, USA.

German Standard DIN 4150, Part 3-1986: Structural Vibration in Buildings: Effects on Structures

International Standards, 2005. ISO14837-1 Mechanical vibration – Ground-borne noise and vibration arising from rail systems – Part 1: General guidance.

New South Wales (NSW) Department of Environment and Climate Change & Water (DECCW): Assessing Vibration: A Technical Guideline, 2006.

NSW Government, 2013, Rail Infrastructure Noise Guideline.

Queensland Government, 2014. Department of Transport and Main Roads, *Code of Practice Volume 2 - Construction Noise and Vibration*, September 2014.

Queensland Government, 2013. Department of Transport and Main Roads *Policy for Development on Land Affected by Environmental Emissions from Transport and Transport Infrastructure Version* 2, May 2013.

Australian Standards 1990. AS2670.2-1990 Evaluation of Human Exposure to Whole-Body Vibration. Part 2: Continuous and Shock-induced Vibration in Buildings (1 Hz to 80 Hz).

Standards Australia, 2001. Australian Standard AS 2670.1-2001: Evaluation of human exposure to whole-body vibration Part 1: General requirements.

Standards Australia, 2004. Australian Standard AS IEC-61672.1-2004: Electroacoustics – Sound level meters Part 1: Specifications

Standards Australia, 2004. Australian Standard AS IEC-60942.1-2004: Electroacoustics – Sound calibrators

Standards Australia, 2004. Australian Standard AS 2775-2004: Mechanical vibration and shock – Mechanical mounting of accelerometers.

Standards Australia, 2004. AS/NZS ISO 717.1 Acoustics – rating of sound insulation in buildings and of building elements. Part 1: airborne sound insulation.

Standards Australia, 2002. Australian Standard AS ISO 11654 Acoustics – Rating of sound absorption – Material and systems.

Appendix A

Report Number 675.10409.00100 Page 1

APPENDIX A - SUMMARY OF THE RAIL NOISE AND VIBRATION ASSESSMENT

APPENDIX A – SUMMARY OF THE RAIL NOISE AND VIBRATION ASSESSMENT

Operational noise assessment

Methodology

A noise and vibration assessment report was prepared for the proposed Thornlie-Cockburn Link (TCL) by SLR in January 2018¹, which sets the basis for the Noise and Vibration Management Plan. A summary of the assessment is presented below.

This assessment included comparison of various scenarios with existing and future operational conditions, with or without mitigation measures. This summary presents assessment the results with mitigations in place.

The following approach was undertaken in order to identify the existing railway noise and vibration levels, the likely changes in noise emissions resulting from the TCL and the benefits achieved through the implementation of reasonable and practicable mitigation measures.

- For the freight railway, source noise and vibration measurements of the existing freight movements were obtained.
- For the existing and proposed passenger railway, historical measurements of Perth passenger trains by SLR were used to establish noise and vibration emission levels.
- Noise and vibration levels at each receiver were predicted for the following scenarios:
 - **'Existing'** Existing infrastructure. This refers to operation of existing freight and passenger railway infrastructure² in 2021 if the TCL was not constructed. On the basis of the agreed criteria, it hereby serves as a comparative benchmark or baseline.
 - 'TCL only' -TCL passenger line only, once operational (in 2021). This scenario excludes noise from the freight line.
 - 'Combined TCL and Existing' The cumulative emissions from simultaneous operation of both TCL and existing infrastructure (in 2021). This includes the relocation of existing rail infrastructure to accommodate the TCL within the existing reserve.
- A specialist model of railway source noise emissions was used to assess the effectiveness of rail
 web dampers at various speeds for both the freight and passenger lines. Note that this model
 uses fixed signal speed limits and does not include for slowing of trains around new stations, as
 such traffic information is not yet determined.
- A series of mitigation treatments were designed such that, as far as is reasonably practicable, final noise and vibration levels resulting from the proposal meet the Design Level.

Detailed modelling prediction methodologies, relevant inputs and assumptions for both noise and vibration are outlined in the SLR assessment report.

Operational Profile

The assessment considered day and night time operational scenarios as follows.

¹ Thornlie-Cockburn Link, Noise and Vibration Assessment, SLR Report No. 675.10409.00100¬-R01, V 4.3, dated January 23, 2018.

² Specifically the #6 Midland Line Up and Down (06MLU and 06MLD) in addition to passenger railway infrastructure (Thornlie, Armadale and Rockingham lines)

Table 1 Modelled Future Rail Volumes for Existing Freight and Proposed Passenger Lines

Lines	Normal Ser and Down I	vice Volumes Directions	Modelled Speed	Basis		
	Total (24 hours)	Day (6.00 am – 10.00 pm)	Night (10.00 pm – 6.00 am)	- Limit, km/h		
Existing Freight Lines (for model calibration)	24	18	6	70 km/h UP 50 km/h DN	Future scenario at	
Future Freight Lines	24	18	6	80	year 2021	
Proposed TCL	128	112	16	80	Existing	
Rockingham (Mandurah) Lines (Note 1)	128	112	16	100	timetables	
Armadale Lines (continuation)	144	126	18	80	=	

Note 1 Corrections for Series B trains here applied on the basis of unsprung mass and length only.

For rail operations, the modelled scenarios for concurrent rail operations include both the dual gauge and passenger main lines with rail traffic data for the relevant assessed scenarios as provided by the PTA as detailed in the table above. Stowed / parked trains were not modelled.

Design assumptions

The study relied on the following assumptions:

- Influence of any new passenger stations on results, e.g. changes in speed profile or effects of building reflections / shielding were conservatively not modelled.
- Noise from existing rail infrastructure does not significantly increase or decrease (due to speed, above track controls etc.) from that measured and modelled in the period prior to operation of the TCI
- Turnouts / joints / diamond crossings not modelled (locations not advised). No adjustments were included for track which is jointed or presents gaps. The assessment relies on the track to be continuously welded and ground smooth to the same specification as existing (or better).
- Any solid continuous noise walls located on the rail reserve boundary are assumed to have a minimum height requirement of 2.4 m in line with typical security considerations.
- The distribution in individual train noise and vibration emissions (say due to length, speed and condition) was considered the same throughout each day.
- Freight rail trackform is consistent across alignment as high stiffness / uninsulated (no specific vibration mitigation controls) with dynamic stiffness above 800 MN/m, AS50kg rail on concrete monobloc sleepers.
- Removing / modifying the existing ballasted track structure was not considered to be reasonably practicable to mitigate noise and vibration issues.
- The methodology used in GBN calculations used a theoretical adjustment of -27 dB in line with established guidelines; however, an adjustment of -32 dB is likely to be more appropriate in the experience of the author subject to further study of local conditions.
- Reasonable similarity in ground propagation effects between the locations used for baseline measurements and those near receiver positions.
- The analysis is based on vibration measured in the vertical direction only with adjustments for transverse / longitudinal vibration components (which are considered to be of minimal consequence at extended distances as captured in the design uncertainty).
- Building amplification effects. In practice they may vary (specific details of each building are not known, influence is already captured in the design uncertainty).

Results with noise mitigation

The following subsections present results forecasted. In summary,

- noise emissions from the TCL only can be reduced in line with the Design Level through the use of rail web dampers and noise walls of the order of 2.4 m in height.
- noise walls of the order of 4.0 metres height and the use of rail web dampers in specific locations would be required to reduce noise emissions from the combined TCL and existing infrastructure to levels which are reasonably consistent with existing infrastructure only (i.e. the Design Levels).

Overall results

The below table summarises overall statistical results of various proposed controls:

- 'Existing' the benchmark / baseline for evaluating whether the proposed treatments can offset the increase in noise levels from the proposal.
- 'Combined TCL and existing', with rail web dampers fitted to passenger lines only.
- 'Combined TCL and existing', with noise walls up to 4.0 m height only.
- 'Combined TCL and existing', with both noise walls up to 4.0 m height and rail web dampers fitted to passenger lines only.

The table shows that the combination of rail web dampers and noise walls of up to 4.0 m height can broadly reduce noise levels from the combined TCL and existing scenario to levels similar to or less than existing. Noting the design uncertainty determined in the assessment, it is important to note that individual results are expected to vary from that forecast depending on local factors.

Appendix A

Report Number 675.10409.00100 Page 5

APPENDIX A - SUMMARY OF THE RAIL NOISE AND VIBRATION ASSESSMENT

Table 2 Forecast railway noise levels per scenario, with mitigation (n= 707 receivers).

Time period	Parameter	Existing Benchmark	Combined TCL and existing, without mitigation	Combined TCL and existing, up to 4.0 m noise walls	Combined TCL and existing, 4.0 m walls, rail web dampers on passenger lines	Comments
Day	Mean	59	60	56	55	3 to 8 dB improvement over existing L _{Aeq,day} noise
L _{Aeq,day}	95% are below	67	68	61	60	levels with noise walls up to 4.0 m.
Trigger level of L _{Aeq,day}	Highest	73	72	65	64	 L_{Aeq,day} noise levels at almost all residences can comply with the Default Design Level with noise
55 dB Default Design Level of	Percentage above investigative trigger level (Note 1)	75%	75%	62%	58%	walls up to 4.0 m only. Decrease in highest level is due to the changes in
L _{Aeq,day} 60 dB	Percentage above Default Design Level (Note ¹)	52%	53%	5%	2%	freight rail alignment.
	Minimum number of residences more than Default Design Level (Notes ^{1,2})	354	362	35	14	
	Number of residences forecast above Design Level (Note 1)	-	83	15	0	-
Night	Mean	54	55	51	50	3 to 8 dB improvement over existing L _{Aeq,night} noise
L _{Aeq,night}	95% are below	62	63	56	55	levels with noise walls up to 4.0 m.
Trigger level of I	Highest	68	67	60	60	 L_{Aeq,day} noise levels at almost all residences can comply with the Default Design Level with noise
Trigger level of L _{Aeq,night} 50 dB Default Design Level of L _{Aeq,night} 55 dB	Percentage above investigative trigger level (Note 1)	75%	75%	63%	58%	walls up to 4.0 m only. Decrease in highest level is due to the changes in
	Percentage above Default Design Level (Note 1)	53%	54%	6%	3%	freight rail alignment.
	Minimum number of residences more than Default Design Level (Notes ^{1,2})	366	371	44	19	-
	Number of residences forecast above Design Level (Note 1)	-	89	19	0	-

Appendix A

Report Number 675.10409.00100 Page 6

APPENDIX A - SUMMARY OF THE RAIL NOISE AND VIBRATION ASSESSMENT

Time period	Parameter	Existing Benchmark	Combined TCL and existing, without mitigation	Combined TCL and existing, up to 4.0 m noise walls	Combined TCL and existing, 4.0 m walls, rail web dampers on passenger lines	Comments			
Max. level	Mean	85	85	81	81	4 to 9 dB improvement over existing with noise			
L _{Amax}	95% are below	96	96	88	88	walls up to 4.0 m.			
Trigger level of L _{Amax} 75 dB Default Design Level of L _{Amax} 80 dB	Highest	102	101	93	93	 Rail web dampers (fitted to passenger railway) aren't effective against high L_{Amax} levels 			
	Percentage above investigative trigger level (Note 1)	79%	80%	78%	78%	associated with the freight railway (some levels are forecast to increase as freight line moves			
	Percentage above Default Design Level (Note 1)			66%	66%	 northward closer to some residences). Decrease in highest level is due to the changes in freight rail alignment. 			
	Minimum number of residences more than Default Design Level (Notes 1,2)	508	511	451	451				

Note 1 The 'trigger' and 'design' levels are defined further in the assessment report. The 'Default Design Level is non-mandatory, set as 5dB above the trigger level prior to the consideration of existing levels.

Note 2 The term 'minimum' is used as there may be similar noise levels at properties further away from the rail reserve and therefore not included in this table.

Note 3 Green indicates improvement from the 'Existing' benchmark scenario or compliance with Default Design Level. Orange indicates degradation from the 'Existing' benchmark scenario.

Operational ground borne noise (GBN) and ground borne vibration (GBV)

Ground borne vibration assessment

The assessment of potential ground-borne vibration levels has referenced ground vibration levels measured at various locations in Perth and in proximity of the TCL rail corridor. A summary of previous ground vibration measurements for rail projects in Perth is outlined in the following figures. Both figures use the same vertical scale for comparison.

Figure 1 Historical vertical vibration levels versus distance, Freight trains in Western Australia, Midland, Thornlie areas

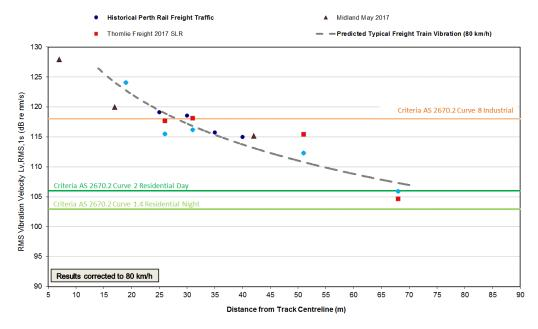
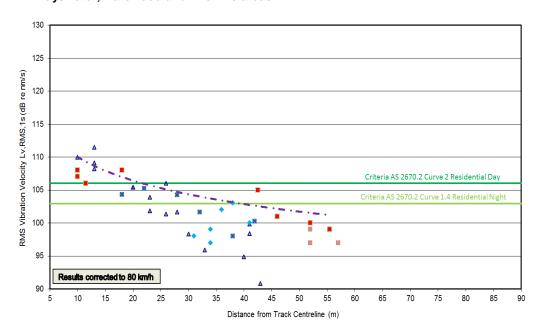


Figure 02 Historical vertical vibration levels versus distance, Perth EMU Series A trains, Midland, Bayswater, Burswood and Thornlie areas



Report Number 675.10409.00100 Page 2 of 4

APPENDIX A - SUMMARY OF THE RAIL NOISE AND VIBRATION ASSESSMENT

Based on the above figures, the vibration assessment criteria may be exceeded at the where vibration sensitive buildings are located within the following distances from the track centreline:

- Residential receptors:
 - Located at least 75 m from the Freight line track centreline during daytime rail operations and approximately 90 m from the track centreline during night-time rail operations.
 - Located at least 20 m from the Passenger line track centreline during daytime rail operations and approximately 40 m from the track centreline during night-time rail operations.
- Industrial premises:
 - Located at least 25 m from the Freight line track centreline.
 - Located at least 12 m from the Passenger line track centreline.

Ground-borne noise assessment

Ground vibration and GBN levels at the nearest receivers were estimated as follows:

- The relationships between vertical ground vibration level and GBN level versus plan distance (site propagation laws) have been determined from the baseline measurements.
- A building coupling loss spectrum is used to convert ground soil vibration levels to building
 foundation vibration levels as per Table 3 based on historical measurements of 1 and 2 storey
 residences in Perth. The difference in overall level is similar to that suggested in FTA guidelines³.

Table 3 Modelled Building Coupling Loss, dB

Third octave band centre frequency, Hz	8	10	12.5	16	20	25	31.5	40	50	63	80	100	125	160	200	250	315
Modelled coupling loss	0.7	5.7	1.7	0.3	-3.0	-8.5	-11.4	-13.4	-15.3	-13.5	-11.5	-7.6	-4.3	-4.4	5.7	-5.4	-2.3

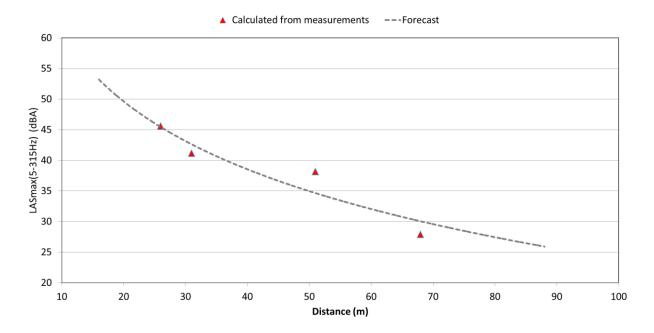
- A correction of -27 dB was used to convert building vibration levels into GBN levels. This is considered to be around 5 dB conservative on the basis that the most recent version of the UK Association of Noise Consultants (ANC) guidelines⁴ on this topic suggests that a -32 dB correction may be more appropriate.
- Ground vibration and GBN levels were then estimated on the basis of the minimum plan distance
 to each receiver for both the existing and proposed temporary rail alignments. Some variance is
 expected in practice depending on geotechnical considerations and the location of any
 intervening underground structures.
- No correction was applied to account for additional ground retention and stabilisation measures.
 In practice some additional attenuation is likely to be provided where the intermediate ground is stabilised, or where deep foundations are employed to construct the noise walls.

The figure below presents forecasted internal regenerated noise levels, on the basis of distance from the existing freight track centreline. Ground-borne (regenerated) noise levels are forecast as follows:

³ C.E. Hanson, D.A. Towers, and L.D. Meister 2006, Transit Noise and Vibration Impact Assessment, Office of Planning and Environment, Federal Transit Administration, Report FTA-VA-90-1003-06, Washington DC.

⁴ Association of Noise Consultants, 2012, ANC Guidelines - Measurement and Assessment of Ground-borne Noise & Vibration

Figure 03 Forecast regenerated ground borne noise (95th percentile L_{ASmax}) versus distance, freight trains



Based on the above figure above, the vibration assessment criteria may be exceeded at the where vibration sensitive buildings are located within 35 m from the Freight line track centreline during daytime rail operations and approximately 50 m from the track centreline during night-time rail operations.

Overall results

The modelling results indicate that for the freight line only, GBN and GBV levels are forecast to be around 10 to 20 dB above recommended trigger levels without specific vibration mitigation.

For the TCL and existing passenger rail lines, GBN and GBV levels are similarly expected to be up to 5 dB above recommended trigger levels. Therefore, the predictions indicate little change in maximum vibration and ground borne noise (GBN) levels at adjacent residential premises as a result of the proposed new passenger rail operations, as vibration emissions from the freight rail operations will remain significantly higher. Local increases may result from simultaneous train passbys and/or the introduction of track features such as turnouts / crossovers and joints.

With regards to some buried services located approximately 10m south of the existing freight line, the new arrangement (with freight moving away and passenger closer), the freight line still controls the maximum vibration levels and therefore by moving the freight further away as a result of the project, the project is arguably reducing vibration impacts on these utilities.

Given the level of available design detail and based on the review undertaken, resilient ballast matting is considered to be the only practicable option in the context of available vibration controls, providing reductions of typically 5 dB in terms of GBV and 10 dB in terms of GBN for both the passenger and freight railways. Note that it has the potential to reliably reduce emissions from the TCL below the recommended trigger levels, but not so with respect to the existing freight rail lines.

Appendix A

Report Number 675.10409.00100 Page 4 of 4

APPENDIX A - SUMMARY OF THE RAIL NOISE AND VIBRATION ASSESSMENT

On this basis, a schedule of suitable resilient ballast matting is recommended for both new freight and passenger rail main lines. Advanced vibration modelling (based on local field measurements and geotechnical data) during the detailed design phase can be undertaken to improve certainty in outcome and identify other options for vibration mitigation, such as ground stiffening, deep barriers or ground soil reinforcement techniques.

Low frequency noise (LFN)

Allowing for typical building constructions in the locality, internal LFN noise levels are forecast to be above the proposed reference curve at distances up to 350 m in free field, meaning that all residents within this distance may occasionally experience low frequency noise causing disturbance.

The project is not able to effectively improve conditions in this regard because:

- Source noise emissions from freight rail engine exhausts are not specifically regulated in Western Australia.
- It is considered impracticable to meet the reference curve at the nearest residential premises within the current regulatory environment. Low frequency noise emissions are elevated in height relative to rolling noise and also extremely difficult to control via screening elements / noise walls.

The level of community response varies greatly depending on individual train movements, in addition to personal sensitivities and the arrangement and condition of the associated built environment. Reducing the engine exhaust noise leading to low frequency noise is most effectively addressed at the source. In some jurisdictions nationally, freight locomotive noise emissions are regulated and must be under prescribed limits (including those related to low frequency noise) in order to access the rail network.

Appendix B

Report Number 675.10409.00100
Page 1 of 14
APPENDIX B – FORECAST AIRBORNE NOISE LEVELS

APPENDIX B - FORECAST AIRBORNE NOISE LEVELS

APPENDIX B – FORECAST AIRBORNE NOISE LEVELS

Predicted noise levels for train passbys with rail noise barriers in Section 6.1

Receptor	-	erations (Ex t mitigation)			erations Fre tigated, nois		Rail Operations Freight and TCL (Mitigated, noise walls and passenger rail dampers)			
	$L_{Aeq,day}$	L _{Aeq,night}	L _{Amax}	L _{Aeq,day}	L _{Aeq,night}	L _{Amax}	L _{Aeq,day}	L _{Aeq,night}	L _{Amax}	
399 Sevenoaks St Beckenham	56	52	82	56	51	81	55	50	81	
399 Sevenoaks St Beckenham	53	48	77	53	48	77	51	46	76	
360 Railway Pde Beckenham	60	55	85	59	54	85	58	53	85	
364 Railway Pde Beckenham	58	53	82	58	53	82	56	51	82	
66 William St Beckenham	58	53	82	58	53	82	56	51	82	
112 Bickley Rd Beckenham	57	53	81	57	52	81	56	51	81	
374 A Railway Pde Beckenham	60	55	84	59	54	84	58	53	84	
50 William St Beckenham	60	55	84	60	55	84	58	53	84	
101 Bickley Rd Beckenham	50	46	75	50	46	75	49	44	75	
376 Railway Pde Beckenham	60	55	84	59	55	84	58	53	84	
105 Bickley Rd Beckenham	51	46	76	51	46	76	49	45	76	
105 Bickley Rd Beckenham	50	45	73	50	45	73	48	43	73	
105 Bickley Rd Beckenham	49	44	73	49	44	73	47	43	73	
105 Bickley Rd Beckenham	46	41	66	46	41	66	44	39	66	
378 Railway Pde Beckenham	60	55	84	59	55	84	58	53	84	
380 Railway Pde Beckenham	60	55	85	60	55	85	58	54	85	
382 Railway Pde Beckenham	60	56	85	60	55	85	59	54	85	
425 Sevenoaks St Beckenham	60	55	83	60	55	84	58	53	83	
384 Railway Pde Beckenham	60	56	85	60	55	85	59	54	85	
427 Sevenoaks St Beckenham	60	55	83	60	55	84	58	53	83	
429 Sevenoaks St Beckenham	60	55	83	60	55	84	58	53	83	
431 Sevenoaks St Beckenham	59	55	83	60	55	84	58	53	83	
433 Sevenoaks St Beckenham	60	55	84	60	55	84	58	53	84	
435 Sevenoaks St Beckenham	60	55	84	60	55	85	58	54	84	
435 Sevenoaks St Beckenham	51	46	77	51	47	78	50	45	77	
386 Railway Pde Beckenham	60	56	85	60	56	85	59	54	85	
437 Sevenoaks St Beckenham	60	55	83	60	55	84	58	53	83	
439 Sevenoaks St Beckenham	60	55	83	60	55	84	58	53	83	
22 Mona Av Beckenham	49	44	69	50	45	70	48	43	69	
24 Carmichael St Beckenham	51	46	73	50	45	71	49	44	71	
24 Mona Av Beckenham	50	45	72	50	45	72	49	44	72	
3 Dulwich St Beckenham	55	50	79	54	49	77	53	48	77	
404 Railway Pde Beckenham	62	57	85	60	56	83	59	54	82	
406 Railway Pde Beckenham	62	57	85	61	56	83	60	55	82	
441 Sevenoaks St Beckenham	59	54	83	59	54	83	57	52	83	
443 Sevenoaks St Beckenham	59	54	83	58	53	83	57	52	83	
445 Sevenoaks St Beckenham	61	56	84	60	55	84	58	53	83	
63 Beckenham St Beckenham	49	44	71	49	44	68	48	43	68	
64 Beckenham St Beckenham	53	48	75	51	46	71	50	45	71	
69 Beckenham St Beckenham	61	57	83	58	53	79	57	52	78	
7 Dulwich St Beckenham	52	47	75	53	48	75	51	46	75	
4 Wilpon St Beckenham	51	46	71	51	46	70	50	45	70	
408 Railway Pde Beckenham	63	58	85	61	56	83	60	55	83	
451 Sevenoaks St Beckenham	62	57	85	58	54	79	57	52	79	
22 Carmichael St Beckenham	48	44	68	50	45	69	48	44	69	
410 Railway Pde Beckenham	63	58	85	61	56	83	60	55	82	
453 A Sevenoaks St Beckenham	62	57	85	58	53	79	57	52	79	
412 Railway Pde Beckenham	63	58	85	61	56	82	60	55	82	
6 Wilpon St Beckenham	50	45	70	51	46	70	50	45	70	
18 Carmichael St Beckenham	48	43	68	50	45	68	48	44	68	
414 Railway Pde Beckenham	63	58	85	61	56	82	60	55	82	
16 Carmichael St Beckenham	48	43	68	49	45	69	48	44	69	
416 Railway Pde Beckenham	63	58	85	61	56	82	60	55	82	
455 Sevenoaks St Beckenham	63	58	85	59	54	79	58	53	79	

Report Number 675.10409.00100 Page 3 of 14

Receptor	-	erations (Ex t mitigation)			erations Frei tigated, nois		Rail Operations Freight and TCL (Mitigated, noise walls and passenger rail dampers)			
	$L_{Aeq,day}$	$L_{Aeq,night}$	L_{Amax}	$L_{Aeq,day}$	$L_{Aeq,night}$	L _{Amax}	$L_{Aeq,day}$	$L_{Aeq,night}$	L _{Amax}	
8 Wilpon St Beckenham	52	48	74	52	47	71	51	46	71	
457 Sevenoaks St Beckenham	62	58	85	59	54	79	58	53	79	
10 Wilpon St Beckenham	52	47	73	52	47	71	51	46	71	
418 Railway Pde Beckenham	63	58	85	61	56	82	60	55	82	
6 Carmichael St Beckenham	50	46	73	50	45	72	49	44	72	
2 Carmichael St Beckenham	63	58	85	61	57	82	60	56	82	
8 Carmichael St Beckenham	46	41	65	47	43	66	46	42	66	
461 Sevenoaks St Beckenham	63	58	86	59	55	80	59	54	80	
4 Carmichael St Beckenham	48	43	70	48	43	68	47	42	68	
14 Wilpon St Beckenham	53	48	74	53	48	73	52	47	73	
463 Sevenoaks St Beckenham	63	58	85	59	54	79	58	53	79	
16 Wilpon St Beckenham	52	47	72	52	47	72	51	47	72	
18 Wilpon St Beckenham	53	49	76	53	48	73	52	47	73	
420 Railway Pde Beckenham	63	58	85	60	55	80	59	55	80	
465 Sevenoaks St Beckenham	62	57	85	58	53	80	57	53	80	
422 Railway Pde Beckenham	63	58	84	60	55	80	59	54	80	
3 Carmichael St Beckenham	49	44	70	50	45	71	49	44	71	
3 Carmichael St Beckenham	50	45	68	51	46	69	50	45	69	
5 Teele St Beckenham	48	43	67	49	44	68	48	43	68	
1 Teele St Beckenham	63	58	85	60	55	80	59	54	80	
3 Teele St Beckenham	57	53	80	55	50	76	54	49	76	
424 Railway Pde Beckenham	63	58	85	60	55	79	59	54	79	
426 Railway Pde Beckenham	63	58	84	59	54	79	58	54	79	
428 Railway Pde Beckenham	63	58	85	60	55	79	59	54	79	
4 Raglan St Beckenham	52	48	71	53	48	71	52	47	71	
6 Raglan St Beckenham	47	42	65	48	43	66	47	42	66	
469 Sevenoaks St Beckenham	63	58	85	60	55	80	59	54	80	
6 Teele St Beckenham	57	52	79	54	49	75	53	49	75	
21 Ireland Cr Beckenham	56	51	77	55	50	73	54	50	73	
430 Railway Pde Beckenham	63	58	85	59	55	79	59	54	79	
19 Ireland Cr Beckenham	55	50	76	55	50	74	54	49	74	
471 Sevenoaks St Beckenham	63	58	85	60	55	80	59	54	80	
50 Ireland Cr Beckenham	63	58	84	58	54	78	58	53	78	
434 Railway Pde Beckenham	63	58	85	59	54	79	58	53	79	
17 Ireland Cr Beckenham	54	49	73	54	50	73	54	49	73	
436 Railway Pde Beckenham	63	58	85	59	54	80	58	53	80	
473 Sevenoaks St Beckenham	63	58	85	60	55	80	59	54	80	
15 Ireland Cr Beckenham	54	49	73	55	50	74	54	49	74	
438 Railway Pde Beckenham	63	58	85	59	54	80	58	53	80	
475 Sevenoaks St Beckenham	63	58	85	60	55	80	59	55	80	
4 Sydenham St Beckenham	54	50	74	54	50	74	54	49	74	
440 Railway Pde Beckenham	62	58	84	58	54	80	58	53	80	
442 A Railway Pde Beckenham	62	58	84	59	54	81	58	53	81	
477 Sevenoaks St Beckenham	62	58	85	59	55	79	59	54	79	
442 B Railway Pde Beckenham	62	58	84	59	54	81	58	53	81	
1580 Albany Hwy Beckenham	58	53	79	58	53	79	57	52	79	
446 Railway Pde Beckenham	61	57	84	59	54	81	58	53	81	
450 Railway Pde Beckenham	62	57	84	60	55	81	59	54	81	
452 Railway Pde Beckenham	62	58	84	59	55	79	59	54	79	
454 Railway Pde Beckenham	61	57	84	58	54	78	58	53	78	
456 Railway Pde Beckenham	62	57	84	59	55	79	59	54	79	
456 Railway Pde Beckenham	55	50	78	53	48	73	52	47	73	
456 Railway Pde Beckenham	54	49	77	52	48	73	52	47	73	
6 Brookland St Beckenham	60	55	82	57	52	76	56	51	76	
458 Railway Pde Beckenham	61	56	83	59	54	78	58	53	78	

Report Number 675.10409.00100 Page 4 of 14

Receptor	-	erations (Ex t mitigation)			erations Fre tigated, nois		Rail Operations Freight and TCL (Mitigated, noise walls and passenger rail dampers)			
	$L_{Aeq,day}$	L _{Aeq,night}	L _{Amax}	$L_{Aeq,day}$	L _{Aeq,night}	L _{Amax}	$L_{Aeq,day}$	L _{Aeq,night}	L _{Amax}	
464 Railway Pde Beckenham	62	57	83	60	55	80	59	54	80	
18 Brookland St Beckenham	61	56	84	57	52	76	56	51	76	
18 Brookland St Beckenham	60	55	82	57	52	75	56	51	75	
466 Railway Pde Beckenham	61	57	84	59	54	81	58	53	81	
20 Brookland St Beckenham	60	56	83	56	51	76	55	50	76	
20 Brookland St Beckenham	51	46	71	51	47	71	50	46	70	
476 Railway Pde Beckenham	59	55	84	59	55	84	59	54	84	
478 Railway Pde Beckenham	59	54	84	59	54	83	59	54	83	
34 Brookland St Beckenham	59	54	83	54	49	73	53	48	73	
9 Pinewood Wlk	63	58	92	57	52	85	57	52	85	
480 Railway Pde Beckenham	59	54	84	59	54	83	58	54	83	
482 Railway Pde Beckenham	59	54	84	58	53	83	58	53	83	
484 Railway Pde Beckenham	59	54	85	58	54	85	58	53	85	
484 Railway Pde Beckenham	57	52	84	58	53	84	57	53	84	
2 Rochester Av Beckenham	55	50	82	56	51	82	56	51	82	
3 Rochester Av Beckenham	59	54	86	59	54	86	59	54	86	
7 Rochester Av Beckenham	59	54	85	59	54	85	59	54	85	
23 Burham Rd	56	51	84	52	47	80	52	47	80	
19 Burham Rd	59	54	87	53	48	81	53	48	81	
15 Burham Rd	61	56	89	54	49	82	54	49	82	
13 Burham Rd	61	56	90	55	50	83	55	50	83	
11 Burham Rd	62	57	90	56	51	84	56	51	84	
7 Burham Rd	63	58	91	58	53	86	57	53	86	
3 Burham Rd	60	55	88	58	53	86	57	52	86	
5 Burham Rd	61	56	89	58	53	86	58	53	86	
1 Burham Rd	59	54	87	58	53	86	57	52	86	
40 Dudley Rd	58	54	86	57	52	85	57	52	85	
42 Dudley Rd	58	54	86	57	52	85	57	52	85	
44 Dudley Rd	59	54	87	57	53	86	57	52	86	
46 Dudley Rd	59	54	87	58	53	86	58	53	86	
48a Dudley Rd	59	54	87	58	53	86	58	53	86	
48b Dudley Rd	59	54	87	58	54	86	58	53	86	
50 Dudley Rd	59	54	87	58	53	86	58	53	86	
50 Edinbridge Rd	53	49	81	53	48	81	53	48	81	
52 Edinbridge Rd	58	54	86	58	53	86	57	53	86	
18 Rupert St	55	50	83	55	50	83	54	49	83	
25 Rimmer Ln	56	51	84	54	49	82	53	49	82	
45 O'dell St	58	53	86	55	50	83	54	50	83	
43 O'dell St	58	54	86	55	51	83	55	50	83	
41 O'dell St	59	54	87	56	51	84	55	50	84	
39 O'dell St	59	54	87	56	51	84	55	50	84	
37 O'dell St	59	55	87	56	51	84	55	50	84	
35 O'dell St	60	55	88	56	51	84	55	51	84	
33 O'dell St	60	55	88	56	52	84	56	51	84	
31 O'dell St	60	55	88	57	52	84	56	51	84	
19 Corriedale Pl	67	62	95	65	60	93	64	60	93	
21 Corriedale PI	59	54	87	57	52	85	56	51	85	
29 O'dell St	60	55	88	57	52	85	56	51	85	
27 O'dell St	62	57	90	59	54	87	58	53	87	
25 O'dell St	61	56	89	55	50	83	54	49	83	
24a Southdown Pl	72	67	98	56	51	85	56	51	85	
17 Corriedale PI	58	54	86	55	50	83	54	49	83	
67b Lester Drv	65	60	94	56	51	84	55	50	84	
24b Southdown Pl	72	67	98	58	53	87	57	53	87	
24c Southdown PI	72	67	99	58	53	87	57	53	87	
67a Lester Drv	63	59	92	57	52	84	56	51	84	

Report Number 675.10409.00100 Page 5 of 14

Receptor	-	erations (Ex t mitigation)			erations Fre tigated, nois		Rail Operations Freight and TCL (Mitigated, noise walls and passenger rail dampers)			
	L _{Aeq,day}	$L_{Aeq,night}$	L _{Amax}	$L_{Aeq,day}$	L _{Aeq,night}	L _{Amax}	L _{Aeq,day}	$L_{Aeq,night}$	L _{Amax}	
24d Southdown PI	72	67	99	58	53	86	57	52	86	
24e Southdown Pl	72	68	99	58	53	87	58	53	87	
24f Southdown PI	73	68	99	58	53	87	58	53	87	
15 O'dell St	64	59	92	57	52	85	56	51	84	
13 O'dell St	64	59	92	57	52	84	55	51	83	
24g Southdown Pl	73	68	99	59	54	87	58	53	87	
11 O'dell St	64	60	92	57	52	85	56	51	84	
9 Nyandi Ct	67	63	97	61	56	89	60	55	89	
7 O'dell St	65	61	93	58	53	86	57	52	85	
5 O'dell St	66	62	94	57	53	86	57	52	86	
3 O'dell St Thornlie	69	65	97	60	55	88	59	54	88	
3 O'dell St Thornlie	68	63	95	62	58	91	62	57	91	
103 Spring Rd	66	61	93	61	56	89	60	55	88	
104 Spring Rd	65	61	92	57	52	85	56	51	85	
106 Spring Rd	67	62	94	59	54	87	59	54	87	
106 Spring Rd	62	58	90	58	54	86	58	53	86	
2 Banksia Circle	56	51	84	55	50	83	54	49	82	
110 Lyrebird Way	57	53	86	56	52	85	56	51	85	
5 Spencer Rd	57	52	85	57	52	85	57	52	85	
	63	58	92	58	54	87	58	53	87	
123 Lyrebird Way				59						
121 Lyrebird Way	66	61	95		54	87	59	54 54	87	
119 Lyrebird Way	63	58	91	59	54	87	58		87	
117 Lyrebird Way	64	59	92	59	54	87	59	54	87	
115 Lyrebird Way	62	57	90	58	53	86	58	53	86	
5 Debenham St	53	48	81	53	48	81	52	48	81	
113 Lyrebird Way	63	58	91	59	54	87	58	53	87	
111 Lyrebird Way	62	57	91	58	54	87	58	53	86	
7 Debenham St	55	50	83	55	50	83	54	49	83	
109 Lyrebird Way	63	58	92	58	54	87	58	53	86	
11 Debenham St	56	51	84	55	50	83	55	50	83	
107 Lyrebird Way	61	56	90	58	53	85	57	52	85	
105 Lyrebird Way	63	58	91	59	54	87	58	53	87	
13 Debenham St	55	50	83	54	50	82	53	49	82	
103 Lyrebird Way	59	54	87	57	53	85	57	52	85	
15 Debenham St	56	51	83	55	50	83	54	50	82	
101 Lyrebird Way	66	61	95	59	54	87	58	53	87	
28 Kidman Ct	61	56	89	60	55	88	59	54	88	
30 Kidman Ct	58	53	87	57	53	86	57	52	85	
34 Kidman Ct	55	50	84	55	50	83	55	50	83	
32 Kidman Ct	55	50	84	55	50	83	54	49	83	
99 Lyrebird Way	61	56	90	58	53	86	57	53	86	
26 Kidman Ct	63	58	92	57	52	84	56	51	84	
97 Lyrebird Way	63	58	91	59	54	87	58	53	87	
Yale Primary School	56	52	85	55	50	83	54	49	83	
24 Kidman Ct	62	58	91	57	53	86	57	52	85	
95 Lyrebird Way	61	56	90	58	53	86	57	52	86	
22 Kidman Ct	63	58	92	58	53	86	57	53	86	
93 Lyrebird Way Thornlie	63	58	91	58	53	86	58	53	86	
20 Kidman Ct	64	59	93	58	53	86	58	53	86	
91 Lyrebird Way	65	60	93	59	54	87	58	54	87	
18 Kidman Ct	63	58	91	58	53	86	57	52	85	
88 Partridge Way	63	59	92	59	54	87	59	54	87	
86 Partridge Way	63	58	92	59	54	87	59	54	87	
16 Kidman Ct	63	58	92	58	53	86	57	52	85	
84 Partridge Way	62	57	91	58	53 54	86	58	53	86	
	62	57 57	91	57					85	
14 Kidman Ct	02	۱۲	91	31	53	85	57	52	00	

Report Number 675.10409.00100 Page 6 of 14

Receptor	-	erations (Ex t mitigation)	•		erations Fre tigated, nois		Rail Operations Freight and TCL (Mitigated, noise walls and passenger rail dampers)			
	$L_{Aeq,day}$	L _{Aeq,night}	L _{Amax}	$L_{Aeq,day}$	L _{Aeq,night}	L _{Amax}	$L_{Aeq,day}$	L _{Aeq,night}	L _{Amax}	
12 Kidman Ct	62	57	91	58	53	86	57	52	85	
82 Partridge Way	62	57	91	59	54	87	58	53	87	
79 Lyrebird Way	62	58	91	58	53	86	57	53	86	
10 Kidman Ct	62	57	90	57	53	85	57	52	85	
8 Kidman Ct	62	57	91	58	53	86	57	52	85	
77 Lyrebird Way	66	61	94	60	55	88	59	54	87	
6 Kidman Ct	61	57	90	57	53	85	57	52	85	
75 Lyrebird Way	65	60	93	58	54	86	58	53	86	
73 Lyrebird Way	66	61	95	59	55	87	59	54	87	
4 Kidman Ct	62	58	91	57	53	85	57	52	85	
2 Kidman Ct	63	58	92	58	53	86	57	52	86	
71 Lyrebird Way	63	58	92	60	55	88	59	54	88	
69 Lyrebird Way	63	58	91	60	55	88	59	54	88	
81 Lyrebird Way	62	57	91	59	54	87	58	53	86	
67 Lyrebird Way	63	58	92	59	55	87	59	54	87	
80 Greenway Ave	61	56	89	57	52	85	57	52	85	
65 Lyrebird Way	66	61	94	60	55	88	59	54	88	
78 Greenway Ave	60	55	89	57	52	85	56	52	85	
76 Greenway Ave	61	56	90	57	52	85	56	51	85	
63 Lyrebird Way	60	55	89	59	54	87	58	53	87	
74 Greenway Ave	62	58	91	58	53	85	57	52	85	
74 Partridge Way	60	55	88	59	54	87	58	53	87	
72 Greenway Ave	61	56	89	57	53	85	57	52	85	
76 Partridge Way	63	58	91	60	55	88	59	54	88	
70 Greenway Ave	64	59	93	57	52	85	57	52	85	
78 Partridge Way	62	57	91	58	53	86	58	53	86	
68 Greenway Ave	62	57	91	57	53	85	57	52	85	
66 Greenway Ave	62	57	91	58	53	86	57	52	85	
80 Partridge Way	62	57	91	59	54	87	58	54	87	
82 Greenway Ave	63	58	92	58	53	86	57	52	86	
83 Lyrebird Way	63	58	92	59	54	87	58	53	87	
64 Greenway Ave	61	56	90	57	52	85	56	51	84	
•	63	59	92	58	53	86	57	52	85	
62 Greenway Ave 86 Muriel Ct Cockburn Central	56	59 51	79	58	53		57	52	79	
	60	55	88	57	52 52	79 85	56	52	85	
60 Greenway Ave		56	89	58	53			53	86	
87 Lyrebird Way	61					86	57			
58 Greenway Av Thornlie	64	59 60	93	60	55	88	59	55	88	
90 Partridge Way	64	60	93	60	55	88	60	55 54	88	
92 Partridge Way	64	59	92	60	55	89	59	54	89	
56 Greenway Av Thornlie	62	57	90	58	53	86	58	53	86	
54 Greenway Av Thornlie	65	60	94	60	55	88	59	54	88	
94 Partridge Way	67	62	95	60	55	92	60	55	92	
52 Greenway Ave	67	62	95	60	55	88	60	55	88	
96 Partridge Way	68	63	97	61	56	91	61	56	91	
98 Partridge Way	67	63	96	60	56	91	60	55	91	
48 Greenway Ave	66	62	95	59	55	87	59	54	87	
100 Partridge Way	67	62	96	60	56	92	60	55	92	
102 Partridge Way	67	62	96	60	56	92	60	55	92	
46 Greenway Ave	65	60	94	59	54	87	58	53	87	
44 Greenway Ave	65	60	94	59	54	87	58	53	87	
104 Partridge Way	64	60	93	59	55	90	59	54	90	
106 Partridge Way	64	59	92	59	54	88	58	53	88	
42 Greenway Ave	65	60	94	59	54	87	58	53	87	
40 Greenway Ave	65	61	94	59	54	87	58	53	87	
108 Partridge Way	63	58	92	59	54	87	58	54	87	
38 Greenway Ave	66	61	95	59	54	87	58	54	87	

Report Number 675.10409.00100 Page 7 of 14

Receptor	-	erations (Ex t mitigation)	•		erations Fre tigated, nois		Rail Operations Freight and TCL (Mitigated, noise walls and passenger rail dampers)			
	L _{Aeq,day}	L _{Aeq,night}	L _{Amax}	L _{Aeq,day}	L _{Aeq,night}	L _{Amax}	L _{Aeq,day}	L _{Aeq,night}	L _{Amax}	
110 Partridge Way	64	59	93	59	54	88	59	54	88	
36 Greenway Ave	64	59	93	58	53	86	58	53	86	
112 Partridge Way	67	62	96	59	55	87	59	54	87	
34 Greenway Ave	66	61	94	59	54	87	59	54	87	
114 Partridge Way	66	61	95	60	55	88	60	55	88	
32 Greenway Ave	64	59	93	58	53	86	58	53	86	
116 Partridge Way	65	60	93	59	54	87	59	54	87	
30 Greenway Ave	64	59	92	58	53	86	57	53	86	
28 Greenway Ave	65	60	93	59	54	87	58	53	87	
120 Partridge Way	64	59	93	59	54	87	59	54	87	
26 Greenway Ave	64	59	93	59	54	87	58	54	87	
122 Partridge Way	64	59	93	59	54	86	58	53	86	
24 Greenway Ave	62	58	91	58	54	86	58	53	86	
22 Greenway Ave	61	56 56	90	58	53	86	58	53	86	
	63	58	90	59	53 54	87	58	53	87	
124 Partridge Way										
20 Greenway Ave	65	60	94	58	53	86	57	52	86	
126 Partridge Way	65	60	94	61	56	90	61	56	90	
18 Greenway Ave	63	58	91	59	54	87	58	54	87	
128 Partridge Way	67	62	96	62	57	91	62	57	91	
118 Cameron St	67	62	96	65	60	93	64	60	93	
21 Elliot Pl	63	58	92	62	58	90	62	57	90	
23 Elliot Pl	68	64	97	61	56	89	60	55	89	
14 Carakine Grove	65	60	94	58	53	86	58	53	86	
12 Carakine Grove	66	61	95	59	54	87	58	53	87	
10 Carakine Grove	66	61	95	58	53	86	57	52	86	
8 Carakine Grove	67	62	96	58	54	86	58	53	86	
6 Carakine Grove	67	62	96	59	54	86	58	53	86	
4 Carakine Grove	67	62	96	58	54	86	58	53	86	
2 Carakine Grove	66	61	95	59	54	86	58	53	86	
1 Nyandi Ct	67	62	96	59	54	87	59	54	87	
3 Nyandi Ct	67	62	96	60	55	88	59	54	88	
5 Nyandi Ct	67	62	96	61	56	89	60	55	89	
9 Mesa Pl	58	53	87	55	51	83	55	50	83	
11 Nyandi Ct	67	62	96	60	55	88	60	55	88	
15 Nyandi Ct	67	62	96	60	55	88	59	54	88	
17 Nyandi Ct	67	63	97	59	54	87	59	54	87	
19 Nyandi Ct	68	63	97	59	54	87	58	54	87	
21 Nyandi Ct		63	97	59	54	86			86	
23 Nyandi Ct	68 65	60	94	58	54	86	58 58	53 53	86	
	66	61	95	58	53	86	57	53	86	
27 Nyandi Ct										
29 Nyandi Ct	67	62	96	58	53	85	57	52	85	
31 Nyandi Ct	65	60	94	57	52	85	57	52	85	
33 Nyandi Ct	65	60	94	58	53	86	57	52	86	
35 Nyandi Ct	64	60	93	57	52	85	57	52	85	
37 Nyandi Ct	62	57	92	56	51	84	55	50	84	
39 Nyandi Ct	64	60	93	57	52	85	57	52	85	
41 Nyandi Ct	64	59	93	57	52	84	56	51	84	
43 Nyandi Ct	65	60	94	57	52	85	56	51	85	
45 Nyandi Ct	65	60	94	57	52	85	56	51	85	
47 Nyandi Ct	65	60	94	57	52	84	56	51	84	
101 Hughes St	56	51	85	57	52	85	56	51	85	
2 Mclean Rd	60	55	89	58	53	86	57	53	86	
4 Mclean Rd	67	62	96	58	54	86	58	53	86	
6 Mclean Rd	67	62	96	59	55	87	59	54	87	
8 Mclean Rd	67	63	96	59	54	87	58	53	87	
10 Mclean Rd	67	63	96	59	54	87	58	53	86	
TO INICIOUIT I LU	01	00	50	00	υ Τ	01	00	00	00	

Report Number 675.10409.00100 Page 8 of 14

Receptor	-	erations (Ex t mitigation)	•		erations Frei tigated, nois		Rail Operations Freight and TCL (Mitigated, noise walls and passenger rail dampers)			
	$L_{Aeq,day}$	$L_{Aeq,night}$	L _{Amax}	$L_{Aeq,day}$	$L_{Aeq,night}$	L_{Amax}	$L_{Aeq,day}$	$L_{Aeq,night}$	L _{Amax}	
12 Mclean Rd	68	63	97	59	54	87	58	53	87	
14 Mclean Rd	68	63	97	59	54	87	59	54	87	
16 Mclean Rd	68	63	97	59	54	87	58	53	87	
18 Mclean Rd	69	64	98	60	55	87	59	54	87	
18a Mclean Rd	69	65	98	59	54	87	59	54	87	
24 Mclean Rd	68	63	97	58	53	86	58	53	86	
26 Mclean Rd	68	63	97	58	54	86	58	53	86	
28 Mclean Rd	68	63	97	58	53	86	58	53	86	
30 Mclean Rd	68	63	97	58	53	86	58	53	86	
32 Mclean Rd	68	63	97	58	53	86	58	53	86	
34 Mclean Rd	68	63	97	58	54	86	58	53	86	
36 Mclean Rd	68	63	97	58	53	86	57	53	85	
38 Mclean Rd	65	60	94	56	51	84	55	50	84	
40 Mclean Rd	65	60	94	57	52	84	56	51	84	
42 Mclean Rd	64	59	93	56	51	84	55	50	83	
44 Mclean Rd	63	58	92	56	51	83	55	50	83	
46 Mclean Rd	61	56	90	55	50	83	54	50	83	
39 Mclean Rd	62	58	91	59	54	87	59	54	87	
48 Mclean Rd	59	54	88	55	50	83	54	49	82	
41 Mclean Rd	62	57	91	59	54	87	58	53	86	
43 Mclean Rd	61	56	90	58	53	85	57	52	85	
12 Dowarn Grn	61	56	90	58	53	86	57	52	86	
11 Dowarn Grn	67	62	96	59	54	86	58	53	86	
9 Barraberry Rtt	63	58	92	59	55	87	59	54	87	
7 Dowarn Grn	64	59	93	56	51	84	56	51	84	
3 Dowarn Grn	61	56	90	55	50	83	54	49	82	
4 Dowarn Grn	64	59	92	60	55	88	60	55	88	
5 Barraberry Rtt	60	55	89	57	53	85	57	52	85	
7 Barraberry Rtt	63	58	92	59	54	87	59	54	87	
89 Lyrebird Way	62	57	91	59	54	87	58	54	87	
11 Barraberry Rtt	63	58	92	59	54	86	58	53	86	
13 Barraberry Rtt	62	57	91	59	54	86	58	53	86	
15 Barraberry Rtt	64	59	93	60	55	88	59	55	88	
17 Barraberry Rtt	62	58	91	59	54	86	58	53	86	
19 Barraberry Rtt	57	52	85	53	48	81	52	47	81	
2 Nicholson Ct	61	56	90	57	53	85	57	52	85	
4 Nicholson Ct	65	60	94	55	50	83	55	50	83	
6 Nicholson Ct	64	59	93 92	55 54	50 49	82	54	49	82 82	
8 Nicholson Ct 10 Nicholson Ct	62	59 57	91	53	49	82 80	54 52	49 47	80	
	63	58	91		49			49		
12 Nicholson Ct	61	56	90	54 53	49 48	81 81	53 52		81 80	
14 Nicholson Ct 24 Lansdowne Ent	64	59	93	55	50	83	54	48 49	82	
4 Hedgeley Way	59	59 54	88	52	47	80	51	49	79	
27 Lansdowne Ent	64	59	93	58	53	85	57	52	85	
3 Hedgeley Way	57	53	86	51	46	79	50	45	78	
1 Hedgeley Way	56	52	85	53	48	81	52	48	81	
29 Lansdowne Ent	64	59	93	57	52	85	57	52	84	
31 Lansdowne Ent	63	59	92	56	52	84	56	51	84	
33 Lansdowne Ent	64	59	92	57	52	85	57	52	84	
35 Lansdowne Ent	64	59	93	57	53	85	57	52	85	
37 Lansdowne Ent	63	58	92	56	51	86	55	51	86	
39 Lansdowne Ent	64	59	93	57	52	85	56	52	85	
41 Lansdowne Ent	64	59	93	57	52	85	57	52	85	
	1 UT	υÜ	J	J 01	UZ.	UU	- 01	UZ.	UU	
43 Lansdowne Ent	64	59	93	57	52	84	56	51	84	

Report Number 675.10409.00100 Page 9 of 14

Receptor	-	erations (Ex t mitigation)			erations Fre tigated, nois		Rail Operations Freight and TCL (Mitigated, noise walls and passenger rail dampers)			
	$L_{Aeq,day}$	$L_{Aeq,night}$	L_{Amax}	$L_{Aeq,day}$	L _{Aeq,night}	L_{Amax}	$L_{Aeq,day}$	$L_{Aeq,night}$	L _{Amax}	
47 Lansdwone Ent	64	59	93	57	52	85	57	52	85	
49 Lansdowne Ent	66	61	95	58	53	86	57	53	85	
51 Lansdowne Ent	64	59	93	57	52	84	56	51	84	
53 Lansdowne Ent	59	55	88	55	50	83	55	50	83	
55 Lansdowne Ent	63	58	92	55	50	84	54	50	84	
61 Lansdowne Ent	61	56	90	55	50	82	54	49	82	
59 Lansdowne Ent	64	59	93	55	51	85	55	50	85	
57 Lansdowne Ent	68	63	97	61	56	88	60	56	88	
18 Browallia CI Canning Vale	63	58	92	57	52	84	56	51	84	
16 Browallia Cl	62	57	91	57	52	85	57	52	85	
21 Jubaea Ct	61	56	90	57	52	85	56	52	85	
19 Jubaea Ct	63	59	92	55	50	84	55	50	84	
17 Jubaea Ct	63	58	91	55	50	82	54	49	82	
15 Jubaea Ct	60	56	89	54	49	81	53	48	81	
13 Jubaea Ct	58	53	87	53	48	81	53	48	81	
28 Jubaea Ct	62	57	91	56	51	84	56	51	84	
26 Jubaea Ct	61	57	90	55	50	85	55	50	85	
9 Lakes Way	62	57	91	51	46	79	51	46	79	
7 Mesa Pl	60	55	89	56	51	84	55	50	84	
5 Mesa Pl	61	56	90	55	50	83	55	50	83	
3 Mesa Pl	61	56	90	55	50	83	55	50	83	
2 Mesa Pl	60	55	89	55	50	83	55	50	83	
34 Woodhouse Cct	58	53	87	55	50	82	54	49	82	
32 Woodhouse Cct	58	53	87	56	51	83	55	50	83	
30 Woodhouse Cct	57	52	86	56	51	84	56	51	84	
28 Woodhouse Cct	57	52	86	56	51	83	55	50	83	
26 Woodhouse Cct	59	54	88	56	51	83	55	50	83	
24 Woodhouse Cct	59	54 54	88	56	51	84	55	51	84	
22 Woodhouse Cct	58	53	87	56	51	84	55	50	84	
20 Woodhouse Cct	58	53	87	54	50	82	54	49	82	
18 Woodhouse Cct	59	55 54	88	55	51	83	55	50	83	
16 Woodhouse Cct	59	55	88	56	51	83	55	50	83	
14 Woodhouse Cct 12 Woodhouse Cct	60	55	88 88	56 56	51	83	55	50	83 83	
	59	54 53	87	56	51	83	55	50	83	
10 Woodhouse Cct	58				51	83	55	50		
8 Woodhouse Cct	60	55	89	56	51	83	55	50	83	
15 Woodhouse Cct	62	58	91	55	50	83	55	50	83	
6 Woodhouse Cct	60	55	89	56	52	84	56	51	84	
13 Woodhouse Cct	61	57	90	54	49	81	53	48	81	
11 Woodhouse Cct	62	57	91	53	48	82	53	48	82	
Canning Vale Long Day Centre	62	57	91	53	49	82	53	48	82	
5 Steppe Ct	54	49	83	53	48	81	52	48	81	
3 Steppe Ct	59	54	88	55	50	83	54	50	83	
10 Steppe Ct	66	61	95	57	52	84	56	51	84	
8 Steppe Ct	66	61	95	57	52	85	57	52	85	
6 Steppe Ct	66	61	95	59	54	86	58	54	86	
4 Steppe Ct	61	56	90	57	52	85	57	52	85	
2 Steppe Ct	61	56	90	57	52	85	57	52	85	
5 Woodspring Trl Canning Vale	60	55	89	57	52	85	56	51	85	
7 Woodspring Trl Canning Vale	63	58	92	57	52	84	56	52	84	
9 Woodspring Trl Canning Vale	64	60	93	56	51	84	56	51	84	
11 Woodspring Trl Canning Vale	65	60	94	56	52	84	56	51	84	
13 Woodspring Trl Canning Vale	65	60	94	56	51	84	56	51	84	
15 Woodspring Trl Canning Vale	65	61	94	56	51	84	56	51	84	
17 Woodspring Trl Canning Vale	65	60	94	56	51	84	56	51	84	
19 Woodspring Trl Canning Vale	63	58	92	56	51	84	56	51	84	

Report Number 675.10409.00100 Page 10 of 14

Receptor	_	erations (Ex t mitigation)			erations Frei tigated, nois		Rail Operations Freight and TCL (Mitigated, noise walls and passenger rail dampers)			
	$L_{Aeq,day}$	$L_{Aeq,night}$	L _{Amax}	$L_{Aeq,day}$	$L_{Aeq,night}$	L_{Amax}	$L_{Aeq,day}$	$L_{Aeq,night}$	L _{Amax}	
21 Woodspring Trl Canning Vale	61	56	90	56	51	83	55	50	83	
22 Meadowview Mews	62	57	91	57	52	84	56	51	84	
20 Meadowview Mews	61	56	90	57	52	84	56	51	84	
18 Meadowview Mews	61	56	89	57	52	85	56	52	85	
16 Meadowview Mews	60	55	88	56	51	84	56	51	84	
14 Meadowview Mews	59	54	88	55	51	83	55	50	83	
12 Meadowview Mews	62	57	91	56	51	84	56	51	84	
10 Meadowview Mews	60	56	89	54	50	82	54	49	82	
8 Meadowview Mews	62	57	90	57	52	84	56	51	84	
6 Meadowview Mews	62	57	91	56	51	84	56	51	84	
4 Meadowview Mews	63	58	92	57	52	84	56	51	84	
5 Pinewood Wlk	63	58	92	56	52	85	56	51	85	
7 Pinewood Wlk	63	58	91	56	51	85	55	51	85	
9 O'dell St	65	60	93	58	53	85	57	52	85	
11 Pinewood Wlk	62	57	91	57	52	84	57	52	84	
13 Pinewood Wlk	62	57	91	56	52	84	56	51	84	
15 Pinewood Wlk	62	57	91	57	53	85	57	52	85	
21 Pinewood Wlk	58	53	87	54	49	82	53	49	82	
17 Pinewood Wlk	63	58	92	56	51	83	55	50	83	
19 Pinewood Wlk	63	58	92	55	50	84	55	50	84	
41 Parkland Trl	62	57	91	54	50	82	54	49	82	
43 Parkland Trl	63	58	92	55	50	82	54	50	82	
36 Parkland Trl	60	55	89	53	48	81	53	48	80	
38 Parkland Trl	62	58	91	55	50	83	55	50	83	
13 Park Ln	63	58	92	54	50	82	54	49	82	
11 Park Ln	62	57	91	55	50	82	54	49	82	
15 Park Ln	65	60	94	57	53	85	57	52	85	
17 Park Ln	64	59	93	56	51	84	56	51	84	
19 Park Ln	64	59	93	58	53	85	57	52	85	
21 Park Ln	65	60	94	58	53	85	57	52	85	
23 Park Ln	65	60	94	57	52	85	57	52	85	
25 Park Ln	65	60	94	58	53	86	58	53	86	
27 Park Ln	65	60	94	58	53	86	58	53	86	
29 Park Ln	65	60	94	58	53	86	58	53	86	
31 Park Ln	65	60	94	59	54	86	58	53	86	
33 Park Ln	64	59	93	58	54	86	58	53	86	
35 Park Ln	65	60	94	59	54	87	58	54	87	
37 Park Ln	60	55	89	57	53	85	57	52	85	
36 Park Ln	63	58	92	57	52	85	57	52	85	
38 Park Ln	63	58	92	59	54	87	58	54	87	
57 Farifield Gdn	61	56	90	55	50	84	55	50	84	
59 Fairfield Gdn	62	58	91	57	52	85	56	52	85	
61 Fairfield Gdn	63	58	92	58	53	86	58	53	86	
20 Fernleaf Ct	57	53	86	58	53	86	58	53	86	
5 Clements PI	52	47	80	48	44	76	48	43	76	
3 Clements PI	51	46	80	47	42	74	46	41	74	
6 Clements PI	62	57	90	52	47	80	52	47	80	
1 Clements PI	53	48	81	46	41	73	45	41	73	
4 Clements PI	60	55	89	53	48	81	52	47	81	
2 Clements PI	58	53	87	49	44	76	48	44	76	
5 Lakes Way	60	55	89	50	45	78	50	45	78	
7 Lakes Way	62	57	91	51	47	79	51	46	79	
9 Dowarn Grn	66	62	95	58	54	86	58	53	86	
6 Lakes Way	58	53	87	50	45	78	50	45	78	
11 Lakes Way	63	58	92	54	49	81	53	49	81	
:: LUNCO VVUY	62	00	J.	UT	TU	0 1	00	- ∪	83	

Report Number 675.10409.00100 Page 11 of 14

Receptor	-	erations (Ex t mitigation)	•		erations Fre tigated, nois		Rail Operations Freight and TCL (Mitigated, noise walls and passenger rail dampers)			
	$L_{Aeq,day}$	L _{Aeq,night}	L _{Amax}	L _{Aeq,day}	L _{Aeq,night}	L _{Amax}	L _{Aeq,day}	$L_{Aeq,night}$	L _{Amax}	
10 Lakes Way	55	51	84	50	45	78	50	45	78	
15 Lakes Way	60	55	88	53	48	82	53	48	82	
23 Turtle Point Cov	60	55	89	50	45	77	49	44	77	
21 Turtle Point Cov	60	55	89	51	46	79	50	45	79	
19 Turtle Point Cov	61	57	90	50	45	78	49	45	78	
17 Turtle Point Cov	55	50	85	51	46	79	51	46	79	
15 Turtle Point Cov	56	51	85	52	47	80	52	47	80	
13 Turtle Point Cov	49	45	78	49	45	77	49	44	77	
11 Turtle Point Cov	54	49	83	52	47	80	51	46	80	
7 Turtle Point Cov	49	45	79	51	46	78	50	45	78	
5 Turtle Point Cov	54	49	83	52	47	80	51	47	80	
3 Turtle Point Cov	54	49	83	52	47	80	51	47	80	
97 Glen Iris Drv	54	49	82	52	47	79	51	47	79	
99 Glen Iris Drv	59	55	89	52	47	79	51	46	79	
101 Glen Iris Dr Jandakot	57	52	86	53	49	80	52	47	80	
103 Glen Iris Drv	52	47	81	54	49	80	52	48	80	
105 Glen Iris Drv	53	48	81	52	48	78	51	46	78	
109 Glen Iris Drv	50	45	79	51	47	77	50	45	77	
111 Glen Iris Drv	48	44	74	54	49	75	51	47	75	
113 Glen Iris Drv	48	43	76	52	48	76	50	46	76	
115 Glen Iris Drv	48	43	76	52	47	76	50	45	76	
117 Glen Iris Drv	49	44	76	53	48	76	51	46	76	
119 Glen Iris Drv	51	46	77	53	49	77	52	47	77	
121 Glen Iris Drv	49	44	75	50	45	74	49	44	74	
123 Glen Iris Drv	49	44	74	50	45	73	49	44	73	
14 Tulipwood Pl	57	53	84	54	49	79	54	49	79	
125 Glen Iris Drv	51	46	74	51	46	74	50	45	74	
16 Tulipwood Pl	57	52	83	54	49	78	54	49	78	
127 Glen Iris Drv	51	46	74	51	46	73	50	45	73	
18 Tulipwood Pl	58	53	81	56	51	81	56	51	81	
18a Tulipwood Pl South Lake	56	51	79	54	49	78	54	49	78	
20 Tulipwood Pl	59	54	82	58	53	82	58	53	82	
129 Glen Iris Dr Jandakot	49	44	73	49	44	72	48	44	72	
7 Bangalow Pl South Lake	58	53	83	57	52	83	57	52	83	
131 Glen Iris Dr Jandakot	50	45	72	49	45	71	49	44	70	
6 Bangalow PI South Lake	59	54	82	58	53	82	58	53	82	
133 Glen Iris Dr Jandakot	47	42	69	47	42	67	46	41	67	
4 Bangalow PI South Lake	58	54	82	57	53	82	57	52	82	
135 Glen Iris Dr Jandakot	47	42	68	47	43	67	47	42	67	
137 Glen Iris Dr Jandakot	48	43	68	48	44	67	48	43	66	
139 Glen Iris Dr Jandakot	47	42	67	48	43	66	47	42	66	
141 Glen Iris Dr Jandakot	45	40	66	46	41	65	45	40	65	
143 Glen Iris Dr Jandakot	45	41	65	46	41	64	45	40	64	
145 Glen Iris Dr Jandakot	46	42	68	47	42	67	46	41	67	
4 Bonville Glen Jandakot	45	41	65	46	42	65	45	41	64	
6 Bonville Glen Jandakot	45	40	65	46	41	65	45	40	65	
8 Bonville Glen Jandakot	45	40	65	46	41	65	45	40	64	
10 Bonville Glen Jandakot	45	40	65	46	41	65	45	40	64	
14 Bonville Glen Jandakot	45	40	65	46	41	65	45	40	65	
16 Bonville Glen Jandakot	45	42	65	48	43	65	45	42	64	
	48	43	65	48	43		48	43		
18 Bonville Glen Jandakot 15 The Pines Gr Jandakot	48	43	67	49	43	65 67	48	43	65 67	
	47	42	67	48					67	
11 The Pines Gr Jandakot					44	67	48	44		
9 Seale St Beckenham	53	48	77	54	49	77	54	49	77	
7 The Pines Gr Jandakot	50	45	70	51	47	70	51	46	70	
5 The Pines Gr Jandakot	52	47	73	53	48	73	52	47	73	

Report Number 675.10409.00100 Page 12 of 14

Receptor	-	erations (Ex t mitigation)			erations Fre tigated, nois		Rail Operations Freight and TCL (Mitigated, noise walls and passenger rail dampers)			
	$L_{Aeq,day}$	L _{Aeq,night}	L _{Amax}	$L_{Aeq,day}$	$L_{Aeq,night}$	L_{Amax}	$L_{Aeq,day}$	$\mathbf{L}_{Aeq,night}$	L_{Amax}	
3 The Pines Gr Jandakot	51	47	72	53	48	72	52	47	72	
32 Virgilia Tce South Lake	60	55	82	61	56	82	60	55	82	
180 Glen Iris Dr Jandakot	52	47	72	53	48	72	52	47	72	
30 Virgilia Tce South Lake	60	55	82	60	56	82	60	55	82	
28 Virgilia Tce South Lake	60	55	82	61	56	82	60	55	82	
182 Glen Iris Dr Jandakot	50	45	72	51	46	72	50	45	72	
26 Virgilia Tce South Lake	60	55	82	61	56	82	60	56	82	
184 Glen Iris Dr Jandakot	53	48	73	54	49	73	53	49	73	
24 Virgilia Tce South Lake	60	56	82	61	56	82	61	56	82	
190 Glen Iris Dr Jandakot	52	47	73	53	49	73	53	48	73	
22 Virgilia Tce South Lake	60	55	82	60	56	82	60	55	82	
192 Glen Iris Dr Jandakot	52	47	71	53	48	71	52	47	71	
20 Virgilia Tce South Lake	62	57	83	62	58	83	62	57	83	
20 Virgilia Tce South Lake	59	54	81	60	55	81	59	54	81	
198 Glen Iris Dr Jandakot	52	47	71	53	48	71	53	48	71	
16 Virgilia Tce South Lake	60	55	81	60	56	81	60	55	81	
1 Eadie Ct Jandakot	52	48	73	54	49	73	53	48	73	
3 Eadie Ct Jandakot	43	38	62	44	39	62	43	38	61	
14 Virgilia Tce South Lake	59	55	81	60	55	81	60	55	81	
12 Virgilia Tce South Lake	60	55	82	61	56	82	60	56	82	
2 Eadie Ct Jandakot	53	48	73	55	50	73	54	49	73	
4 Eadie Ct Jandakot	45	41	64	47	42	65	46	41	65	
10 Virgilia Tce South Lake	60	55	82	61	56	82	60	55	82	
1 Glacier Way Jandakot	53	48	72	54	49	73	53	49	72	
8 Virgilia Tce South Lake	57	52	79	58	53	79	57	52	79	
6 Virgilia Tce South Lake	60	55	82	61	56	82	60	55	82	
2 Glacier Way Jandakot	52	48	72	54	49	72	53	48	72	
4 Virgilia Tce South Lake	57	53	80	59	54	80	58	53	80	
4 Glacier Way Jandakot	42	37	61	43	39	61	42	38	61	
13a Zillner Cl South Lake	62	57	84	63	58	84	62	58	84	
210 Glen Iris Dr Jandakot	52	48	72	54	49	72	53	48	72	
210 Glen Iris Dr Jandakot	51	46	70	53	48	70	52	47	70	
212 Glen Iris Dr Jandakot	48	43	69	49	45	69	48	44	69	
20 Zillner Cl South Lake	47	42	67	49	44	67	48	43	67	
22 Zillner Cl South Lake	52	47	73	54	49	73	53	48	73	
11 Curalo Mews South Lake	60	56	83	62	57	83	61	56	83	
201 Glen Iris Dr Jandakot	61	56	82	62	57	82	61	56	82	
13 Curalo Mews South Lake	60	55	82	61	57	83	61	56	83	
44 Turnbury Park Dr Jandakot	57	52	77	58	53	77	57	52	77	
44 Turnbury Park Dr Jandakot	54	49	73	55	50	73	54	50	73	
44 Turnbury Park Dr Jandakot	51	46	71	52	47	71	51	46	71	
14 Curalo Mews South Lake	58	53	81	60	55	81	59	54	81	
42 Turnbury Park Dr Jandakot	54	49	74	55	51	74	55	50	74	
42 Turnbury Park Dr Jandakot	49	44	66	50	45	66	49	44	66	
12 Curalo Mews South Lake	59	54	81	60	55	81	59	54	81	
10 Curalo Mews South Lake	58	54	81	60	55	82	59	54	81	
40 Turnbury Park Dr Jandakot	46	41	65	47	43	65	47	42	65	
38 Turnbury Park Dr Jandakot	53	48	74	54	49	74	53	49	74	
6 Curalo Mews South Lake	45	40	64	46	42	65	46	41	64	
8 Curalo Mews South Lake	58	53	82	59	55	82	59	54	82	
36a Turnbury Park Dr Jandakot	53	48	73	54	50	73	54	49	73	
36a Turnbury Park Dr Jandakot	52	47	71	53	49	72	53	48	71	
11a Jeavons PI South Lake	64	59	87	64	59	87	63	59	87	
11 Jeavons Pl South Lake	49	44	68	51	46	69	50	45	68	
15 Jeavons Pl South Lake	61	56	83	61	56	83	60	56	83	
49 Turnbury Park Dr Jandakot	52	47	72	53	48	73	52	47	72	

Report Number 675.10409.00100 Page 13 of 14

Receptor	-	erations (Ex t mitigation			erations Fre tigated, nois		Rail Operations Freight and TCL (Mitigated, noise walls and passenger rail dampers)			
	$L_{Aeq,day}$	$L_{Aeq,night}$	L_{Amax}	$L_{Aeq,day}$	$L_{Aeq,night}$	L_{Amax}	$L_{Aeq,day}$	$L_{Aeq,night}$	L _{Amax}	
17 Jeavons Pl South Lake	58	54	82	60	55	82	59	54	82	
47 Turnbury Park Dr Jandakot	51	46	73	53	48	73	52	47	73	
16 Jeavons Pl South Lake	56	51	80	57	53	80	57	52	80	
45 Turnbury Park Dr Jandakot	52	47	73	53	48	73	52	47	73	
23 Nagambie Cl South Lake	58	53	80	59	54	80	58	53	80	
43 Turnbury Park Dr Jandakot	52	47	73	54	49	73	53	48	73	
18 Nagambie Cl South Lake	59	54	81	60	56	81	60	55	81	
16 Nagambie Cl South Lake	59	54	81	60	55	81	59	55	81	
41 Turnbury Park Dr Jandakot	52	47	72	53	48	73	52	47	72	
39 Turnbury Park Dr Jandakot	52	47	71	53	48	71	52	47	71	
14 Nagambie Cl South Lake	58	53	80	59	54	80	58	54	80	
37 Turnbury Park Dr Jandakot	52	47	71	53	48	71	52	47	71	
12 Nagambie Cl South Lake	49	45	70	51	46	70	50	45	70	
35 Turnbury Park Dr Jandakot	51	46	70	52	47	70	51	46	70	
15 Mclernon PI South Lake	59	55	81	61	56	82	60	55	82	
15 Mclernon PI South Lake	57	53	78	59	54	79	58	53	79	
33 Turnbury Park Dr Jandakot	49	44	69	50	46	70	49	44	70	
34 Turnbury Park Dr Jandakot	49	44	67	50	46	67	50	45	67	
17 Mclernon Pl South Lake	55	50	76	57	52	76	56	51	76	
32 Turnbury Park Dr Jandakot	48	43	69	49	44	69	48	43	69	
4 Brookford Ct Jandakot	50	45	69	51	47	69	50	46	69	
19 Mclernon Pl South Lake	52	47	74	54	49	74	52	47	74	
6 Brookford Ct Jandakot	50	45	69	51	46	69	50	45	69	
18 Jindabyne Hts South Lake	53	49	73	55	50	73	54	49	73	
3 Brookford Ct Jandakot	46	41	66	48	43	66	47	42	66	
8 Brookford Ct Jandakot	50	45	69	51	47	69	50	46	69	
16 Jindabyne Hts South Lake	53	48	73	54	50	73	53	49	73	
10 Brookford Ct Jandakot	50	45	68	52	47	68	51	46	68	
12 Brookford Ct Jandakot	49	44	67	50	45	67	49	45	67	
12 Brookford Ct Jandakot	49 53	44 48	66	50	46	67	50	45	66	
14 Jindabyne Hts South Lake	50	48 45	73 70	55 51	50 46	73 70	53 50	49 45	73 70	
22 Eastney Ct Jandakot			72							
20 Eastney Ct Jandakot	51	46		53	48	72	52	47	72	
15 Wapengo Cl South Lake	50 48	45 43	72	52	47	72	51 49	46	72	
15 Wapengo Cl South Lake 18 Eastney Ct Jandakot	48	43	69 68	50 49	45 45	70 68	49	44	69 68	
	44	39	62	45	41	63	45	40	62	
16 Eastney Ct Jandakot 17 Wapengo Cl South Lake			_	_		-			_	
16 The Lakes Bvd Jandakot	48	43 43	67 69	50 49	45 44	67 69	49	44 43	67 69	
18 The Lakes Bvd Jandakot	47	43	69	49	44	69	48	43	69	
20 The Lakes Bvd Jandakot	57	52	78	58	53	78	57	52	78	
20 The Lakes Bvd Jandakot	49	45	70	51	46	70	50	45	70	
26 The Lakes Bvd Jandakot	51	47	72	53	48	72	52	47	72	
26 The Lakes Bvd Jandakot	49	44	68	50	45	68	50	45	68	
28 The Lakes Bvd Jandakot	56	52	78	57	52	78	57	52	78	
30 The Lakes Bvd Jandakot	54	50	76	56	51	76	55	50	76	
32 The Lakes Bvd Jandakot	54	49	75	55	50	75	54	49	75	
34 The Lakes Bvd Jandakot	51	46	70	52	47	70	51	47	70	
36 The Lakes Bvd Jandakot	50	45	69	51	46	69	50	46	69	
38 The Lakes Bvd Jandakot	53	48	73	54	49	73	53	48	73	
38 The Lakes Bvd Jandakot	51	46	69	52	47	69	51	47	69	
42 The Lakes Bvd Jandakot	53	48	73	54	49	73	53	49	73	
44 The Lakes Bvd Jandakot	52	47	71	53	48	71	52	47	71	
46 The Lakes Bvd Jandakot	52	47	72	53	48	72	52	48	72	
48 The Lakes Bvd Jandakot	51	46	72	52	47	72	51	47	72	
50 The Lakes Bvd Jandakot	50	46	69	52	47	69	51	46	69	
OU THE LAKES DIG JAHUAKUL	JU	40	UJ	JŁ	41	UJ	UI	40	UJ	

Report Number 675.10409.00100 Page 14 of 14

Receptor	Rail Operations (Existing) (Without mitigation)			Rail Operations Freight and TCL (Mitigated, noise walls)		TCL (Mit	erations Fre tigated, nois senger rail (e walls	
	$L_{Aeq,day}$	$L_{Aeq,night}$	L _{Amax}	$L_{Aeq,day}$	$L_{Aeq,night}$	L_{Amax}	$L_{Aeq,day}$	$L_{Aeq,night}$	L _{Amax}
52 The Lakes Bvd Jandakot	51	46	70	52	47	70	51	46	70
54 The Lakes Bvd Jandakot	52	47	72	53	48	72	52	47	72
56 The Lakes Bvd Jandakot	50	45	71	52	47	71	51	46	71
58 The Lakes Bvd Jandakot	50	45	71	51	47	71	51	46	71
60 The Lakes Bvd Jandakot	50	45	71	51	47	71	51	46	71
62 The Lakes Bvd Jandakot	51	47	71	53	48	71	52	47	71
51 The Lakes Bvd Jandakot	51	46	71	52	48	71	52	47	71
25 Imlah Ct Jandakot	51	47	72	53	48	72	52	47	72
21 Imlah Ct Jandakot	52	47	72	53	48	72	52	48	72
60 Muriel Ct Cockburn Central	52	47	75	53	48	75	52	48	75
72 Muriel Ct Cockburn Central	53	49	75	55	50	75	54	49	75
85 Lyrebird Way	64	59	93	59	54	87	58	53	87
23 Kentucky Ct Cockburn Central	54	49	76	55	51	77	55	50	77
23 Junction Bvd Cockburn Central	53	49	77	53	48	77	52	48	77
9 The Pines Gr Jandakot	49	44	68	50	45	69	49	44	68

Page 1 of 10

APPENDIX C - FORECAST GROUND BORNE VIBRATION AND GROUND BORNE NOISE LEVELS

Table 04 Forecast vibration and GBN level exceeding results summary by address (including u_{90}), prior to mitigation

Residential 112 100 106 6 0 37	26 26 32 32 32 28 28 27 27 25	35 35 35 35 35 35 35 35	2 2 19 19	Change
83 24 SOUTHDOWN PL THORNLIE Residential 112 100 106 6 0 37 84 24 SOUTHDOWN PL THORNLIE Residential 112 100 106 6 0 37 87 24 SOUTHDOWN PL THORNLIE Residential 125 103 106 19 0 54 88 24 SOUTHDOWN PL THORNLIE Residential 125 103 106 19 0 54 89 24 SOUTHDOWN PL THORNLIE Residential 116 101 106 10 0 42 90 24 SOUTHDOWN PL THORNLIE Residential 116 101 106 10 0 42	26 26 32 32 28 28 27 27	35 35 35 35 35 35 35	2 19 19 7	0 0
87 24 SOUTHDOWN PL THORNLIE Residential 125 103 106 19 0 54 88 24 SOUTHDOWN PL THORNLIE Residential 125 103 106 19 0 54 89 24 SOUTHDOWN PL THORNLIE Residential 116 101 106 10 0 42 90 24 SOUTHDOWN PL THORNLIE Residential 116 101 106 10 0 42	32 32 28 28 27 27	35 35 35 35	19 19 7	0
88 24 SOUTHDOWN PL THORNLIE Residential 125 103 106 19 0 54 89 24 SOUTHDOWN PL THORNLIE Residential 116 101 106 10 0 42 90 24 SOUTHDOWN PL THORNLIE Residential 116 101 106 10 0 42	32 28 28 27 27	35 35 35	19 7	
89 24 SOUTHDOWN PL THORNLIE Residential 116 101 106 10 0 42 90 24 SOUTHDOWN PL THORNLIE Residential 116 101 106 10 0 42	28 28 27 27	35 35	7	
90 24 SOUTHDOWN PL THORNLIE Residential 116 101 106 10 42	28 27 27	35		0
	27 27			0
	27	35	7	0
91 24 SOUTHDOWN PL THORNLIE Residential 113 101 106 7 0 39			4	0
92 24 SOUTHDOWN PL THORNLIE Residential 113 101 106 7 0 39	25	35	4	0
93 24 SOUTHDOWN PL THORNLIE Residential 109 99 106 3 0 34		35	-1	0
94 24 SOUTHDOWN PL THORNLIE Residential 109 99 106 3 0 34	25	35	-1	0
97 24 SOUTHDOWN PL THORNLIE Residential 113 100 106 7 0 38	26	35	3	0
98 24 SOUTHDOWN PL THORNLIE Residential 113 100 106 7 0 38	26	35	3	0
100 24 SOUTHDOWN PL THORNLIE Residential 122 102 106 16 0 50	30	35	15	0
101 24 SOUTHDOWN PL THORNLIE Residential 122 102 106 16 0 50	30	35	15	0
102 24 SOUTHDOWN PL THORNLIE Residential 112 100 106 6 0 38	26	35	3	0
103 24 SOUTHDOWN PL THORNLIE Residential 112 100 106 6 0 38	26	35	3	0
107 24 SOUTHDOWN PL THORNLIE Residential 126 103 106 20 0 55	32	35	20	0
108 24 SOUTHDOWN PL THORNLIE Residential 126 103 106 20 0 55	32	35	20	0
109 24 SOUTHDOWN PL THORNLIE Residential 108 99 106 2 0 32	24	35	-3	0
110 24 SOUTHDOWN PL THORNLIE Residential 108 99 106 2 0 32	24	35	-3	0
111 24 SOUTHDOWN PL THORNLIE Residential 113 101 106 7 0 39	27	35	4	0
112 24 SOUTHDOWN PL THORNLIE Residential 113 101 106 7 0 39	27	35	4	0
113 24 SOUTHDOWN PL THORNLIE Residential 118 102 106 12 0 45	29	35	10	0
114 24 SOUTHDOWN PL THORNLIE Residential 118 102 106 12 0 45	29	35	10	0
115 24 SOUTHDOWN PL THORNLIE Residential 126 103 106 20 0 55	32	35	20	0
118 24 SOUTHDOWN PL THORNLIE Residential 126 103 106 20 0 55	32	35	20	0
119 24 SOUTHDOWN PL THORNLIE Residential 114 101 106 8 0 40	27	35	5	0
130 24 SOUTHDOWN PL THORNLIE Residential 114 101 106 8 0 40	27	35	5	0
131 24 SOUTHDOWN PL THORNLIE Residential 114 101 106 8 0 39	27	35	4	0
132 24 SOUTHDOWN PL THORNLIE Residential 114 101 106 8 0 39	27	35	4	0
133 24 SOUTHDOWN PL THORNLIE Residential 112 100 106 6 0 38	26	35	3	0
137 24 SOUTHDOWN PL THORNLIE Residential 112 100 106 6 0 38	26	35	3	0
138 24 SOUTHDOWN PL THORNLIE Residential 125 103 106 19 0 54	32	35	19	0
146 24 SOUTHDOWN PL THORNLIE Residential 125 103 106 19 0 54	32	35	19	0
147 24 SOUTHDOWN PL THORNLIE Residential 112 100 106 6 0 38	26	35	3	0
153 24 SOUTHDOWN PL THORNLIE Residential 112 100 106 6 0 38	26	35	3	0
154 24 SOUTHDOWN PL THORNLIE Residential 110 100 106 4 0 34	25	35	-1	0
157 24 SOUTHDOWN PL THORNLIE Residential 110 100 106 4 0 34	25	35	-1	0
158 24 SOUTHDOWN PL THORNLIE Residential 113 101 106 7 0 39	27	35	4	0
166 24 SOUTHDOWN PL THORNLIE Residential 113 101 106 7 0 39	27	35	4	0
167 24 SOUTHDOWN PL THORNLIE Residential 127 104 106 21 0 57	32	35	22	0
186 24 SOUTHDOWN PL THORNLIE Residential 127 104 106 21 0 57	32	35	22	0
187 67 LESTER DR THORNLIE Residential 109 103 106 3 0 34	31	35	-1	0
190 67 LESTER DR THORNLIE Residential 109 103 106 3 0 34	31	35	-1	0
191 24 SOUTHDOWN PL THORNLIE Residential 114 101 106 8 0 39	27	35	4	0
198 24 SOUTHDOWN PL THORNLIE Residential 114 101 106 8 0 39	27	35	4	0
199 24 SOUTHDOWN PL THORNLIE Residential 113 101 106 7 0 39	27	35	4	0
203 24 SOUTHDOWN PL THORNLIE Residential 113 101 106 7 0 39	27	35	4	0
204 24 SOUTHDOWN PL THORNLIE Residential 114 101 106 8 0 40	27	35	5	0
207 24 SOUTHDOWN PL THORNLIE Residential 114 101 106 8 0 40	27	35	5	0
208 24 SOUTHDOWN PL THORNLIE Residential 127 104 106 21 0 56	32	35	21	0
209 24 SOUTHDOWN PL THORNLIE Residential 127 104 106 21 0 56	32	35	21	0
210 24 SOUTHDOWN PL THORNLIE Residential 124 103 106 18 0 53	32	35	18	0
211 24 SOUTHDOWN PL THORNLIE Residential 124 103 106 18 0 53	32	35	18	0
212 67 LESTER DR THORNLIE Residential 108 102 106 2 0 32	30	35	-3	0
233 67 LESTER DR THORNLIE Residential 108 102 106 2 0 32	30	35	-3	0
237 15 O'DELL ST THORNLIE Residential 112 104 106 6 0 37	34	35	2	0
264 15 O'DELL ST THORNLIE Residential 109 103 106 3 0 33	31	35	-2	0
267 17 SOUTHDOWN PL THORNLIE Commercial 122 103 112 10 0 50	32	55	-5	0

ID#	Street Address	Usage	GBV, L _{v,RMS,1s} – dB re 1 nm/s					GBN, L _{ASmax} – dB re 20 μPa					
			Existing Freiaht	Future T line	Limit	Margin	Change	Existing Freiaht	Future T line	Limit	Margin	Change	
268	17 SOUTHDOWN PL THORNLIE	Commercial	122	103	112	10	0	50	32	55	-5	0	
277	13 O'DELL ST THORNLIE	Residential	110	104	106	4	0	35	32	35	0	0	
	11 O'DELL ST THORNLIE	Residential	110	103	106	4	0	34	32	35	-1	0	
	17 SOUTHDOWN PL THORNLIE	Commercial	121	103	112	9	0	49	32	55	-6	0	
	210 SPENCER RD THORNLIE	Residential	121	103	106	15	0	49	32	35	14	0	
	17 SOUTHDOWN PL THORNLIE	Commercial	121	103	112	9	0	49	32	55	-6	0	
	9 O'DELL ST THORNLIE	Residential	110	103	106	4	0	34	32	35	-1	0	
	7 O'DELL ST THORNLIE	Residential	110	103 104	106 106	<u>4</u> 5	0	35 36	32	35 35	0	0	
	5 O'DELL ST THORNLIE	Residential	111 119	103	112	7	0	46	33 31	55	-9	0	
	210 SPENCER RD THORNLIE	Commercial	113	105	106	7	0	38	35	35	3	0	
	5 O'DELL ST THORNLIE 3 O'DELL ST THORNLIE	Residential Residential	113	105	106	7	0	38	35	35	3	0	
	3 O'DELL ST THORNLIE	Residential	113	105	106	7	0	38	35	35	3	0	
	101 SPRING RD THORNLIE	Residential	108	102	106	2	0	31	29	35	-4	0	
	101 SPRING RD THORNLIE	Residential	108	102	106	2	0	31	29	35	-4	0	
	5 O'DELL ST THORNLIE	Residential	108	102	106	2	0	31	29	35	-4	0	
409	3 O'DELL ST THORNLIE	Residential	113	105	106	7	0	38	35	35	3	0	
	3 O'DELL ST THORNLIE	Residential	113	105	106	7	0	38	35	35	3	0	
	3 O'DELL ST THORNLIE	Residential	109	103	106	3	0	33	31	35	-2	0	
	3 O'DELL ST THORNLIE	Residential	109	103	106	3	0	33	31	35	-2	0	
	103 SPRING RD THORNLIE	Residential	108	102	106	2	0	32	30	35	-3	0	
	103 SPRING RD THORNLIE	Residential	108	102	106	2	0	32	30	35	-3	0	
	110 LYREBIRD WAY THORNLIE	Residential	109	100	106	3	0	33	26	35	-2	0	
437	123 LYREBIRD WAY THORNLIE	Residential	113	101	106	7	0	39	28	35	4	0	
438	121 LYREBIRD WAY THORNLIE	Residential	114	102	106	8	0	40	29	35	5	0	
459	106 SPRING RD THORNLIE	Residential	108	102	106	2	0	32	30	35	-3	0	
491	104 SPRING RD THORNLIE	Residential	108	102	106	2	0	32	30	35	-3	0	
515	119 LYREBIRD WAY THORNLIE	Residential	114	102	106	8	0	40	29	35	5	0	
516	119 LYREBIRD WAY THORNLIE	Residential	120	103	106	14	0	48	32	35	13	0	
517	117 LYREBIRD WAY THORNLIE	Residential	115	102	106	9	0	41	29	35	6	0	
533	115 LYREBIRD WAY THORNLIE	Residential	113	101	106	7	0	38	28	35	3	0	
542	117 LYREBIRD WAY THORNLIE	Residential	121	103	106	15	0	49	32	35	14	0	
544	113 LYREBIRD WAY THORNLIE	Residential	113	101	106	7	0	38	28	35	3	0	
603	113 LYREBIRD WAY THORNLIE	Residential	121	103	106	15	0	48	32	35	13	0	
	111 LYREBIRD WAY THORNLIE	Residential	114	101	106	8	0	39	28	35	4	0	
	109 LYREBIRD WAY THORNLIE	Residential	114	102	106	8	0	40	29	35	5	0	
	111 LYREBIRD WAY THORNLIE	Residential	121	103	106	15	0	49	32	35	14	0	
645	107 LYREBIRD WAY THORNLIE	Residential	113	101	106	7	0	38	28	35	3	0	
666	105 LYREBIRD WAY THORNLIE	Residential	114 116	102	106 106	8 10	0	40 42	29 30	35 35	5 7	0	
690	103 LYREBIRD WAY THORNLIE	Residential	118	102		10	0	44			9	0	
	101 LYREBIRD WAY THORNLIE 103 LYREBIRD WAY THORNLIE	Residential	122	103	106 106	16	0	50	32 34	35 35	15	0	
	99 LYREBIRD WAY THORNLIE	Residential Residential	113	104	106	7	0	39	30	35	4	0	
	101 LYREBIRD WAY THORNLIE	Residential	121	104	106	15	0	49	34	35	14	0	
	97 LYREBIRD WAY THORNLIE	Residential	115	103	106	9	0	42	31	35	7	0	
	95 LYREBIRD WAY THORNLIE	Residential	113	102	106	7	0	39	30	35	4	0	
	97 LYREBIRD WAY THORNLIE	Residential	121	105	106	15	0	49	35	35	14	0	
	93 LYREBIRD WAY THORNLIE	Residential	114	103	106	8	0	39	31	35	4	0	
	95 LYREBIRD WAY THORNLIE	Residential	121	105	106	15	0	49	35	35	14	0	
	91 LYREBIRD WAY THORNLIE	Residential	118	104	106	12	0	45	34	35	10	0	
	89 LYREBIRD WAY THORNLIE	Residential	116	103	106	10	0	42	32	35	7	0	
	26 KIDMAN CT THORNLIE	Residential	121	108	106	15	0	49	41	35	14	0	
844	87 LYREBIRD WAY THORNLIE	Residential	114	103	106	8	0	39	30	35	4	0	
	28 KIDMAN CT THORNLIE	Residential	111	103	106	5	0	36	31	35	1	0	
	87 LYREBIRD WAY THORNLIE	Residential	121	105	106	15	0	49	36	35	14	0	
	85 LYREBIRD WAY THORNLIE	Residential	114	103	106	8	0	40	31	35	5	0	
871	24 KIDMAN CT THORNLIE	Residential	117	105	106	11	0	44	36	35	9	0	
876	22 KIDMAN CT THORNLIE	Residential	123	108	106	17	0	51	41	35	16	0	
890	83 LYREBIRD WAY THORNLIE	Residential	114	103	106	8	0	39	31	35	4	0	
891	22 KIDMAN CT THORNLIE	Residential	118	106	106	12	0	45	37	35	10	0	
909	83 LYREBIRD WAY THORNLIE	Residential	121	105	106	15	0	49	35	35	14	0	
914	20 KIDMAN CT THORNLIE	Residential	119	106	106	13	0	46	37	35	11	0	

ID # Street Address	Usage	GBV, L _{v,RMS,1s} – dB re 1 nm/s					GBN,	re 20	20 μPa		
		Existing Freiaht	Future T line	Limit	Margin	Change	Existing Freiaht	Future T line	Limit	Margin	Change
915 81 LYREBIRD WAY THORNLIE	Residential	116	103	106	10	0	42	32	35	7	0
927 81 LYREBIRD WAY THORNLIE	Residential	121	105	106	15	0	49	35	35	14	0
934 79 LYREBIRD WAY THORNLIE	Residential	115	103	106	9	0	41	32	35	6	0
945 18 KIDMAN CT THORNLIE	Residential	116	105	106	10	0	43	35	35	8	0
950 77 LYREBIRD WAY THORNLIE	Residential	111	102	106	5	0	36	29	35	1	0
963 77 LYREBIRD WAY THORNLIE	Residential	116	103	106	10	0	42	32	35	7	0
967 16 KIDMAN CT THORNLIE	Residential	118	106	106	12	0	45	37	35	10	0
976 75 LYREBIRD WAY THORNLIE	Residential	118	104	106	12	0	44	33	35	9	0
993 14 KIDMAN CT THORNLIE 1011 73 LYREBIRD WAY THORNLIE	Residential Residential	117 117	105 104	106 106	11	0	44	36 33	35 35	9	0
1011 73 LYREBIRD WAY THORNLIE 1017 12 KIDMAN CT THORNLIE	Residential	116	105	106	10	0	43	35	35	8	0
1023 10 KIDMAN CT THORNLIE	Residential	120	107	106	14	0	48	38	35	13	0
1030 71 LYREBIRD WAY THORNLIE	Residential	115	103	106	9	0	40	31	35	5	0
1052 10 KIDMAN CT THORNLIE	Residential	116	105	106	10	0	42	35	35	7	0
1055 69 LYREBIRD WAY THORNLIE	Residential	115	103	106	9	0	41	31	35	6	0
1057 71 LYREBIRD WAY THORNLIE	Residential	117	104	106	11	0	44	33	35	9	0
1072 8 KIDMAN CT THORNLIE	Residential	117	105	106	11	0	44	36	35	9	0
1076 67 LYREBIRD WAY THORNLIE	Residential	114	103	106	8	0	40	31	35	5	0
1087 6 KIDMAN CT THORNLIE	Residential	124	109	106	18	0	53	42	35	18	0
1101 6 KIDMAN CT THORNLIE	Residential	115	104	106	9	0	41	34	35	6	0
1110 67 LYREBIRD WAY THORNLIE	Residential	121	105	106	15	0	49	35	35	14	0
1111 63 LYREBIRD WAY THORNLIE	Residential	110	101	106	4	0	35	28	35	0	0
1112 61 LYREBIRD WAY THORNLIE	Residential	110	101	106	4	0	35	28	35	0	0
1123 65 LYREBIRD WAY THORNLIE	Residential	119	104	106	13	0	46	34	35	11	0
1124 65 LYREBIRD WAY THORNLIE	Residential	119	104	106	13	0	46	34	35	11	0
1125 74 PARTRIDGE WAY THORNLIE	Residential	108	100	106	2	0	31	26	35	-4	0
1127 4 KIDMAN CT THORNLIE	Residential	118	106	106	12	0	45	36	35	10	0
1145 74 PARTRIDGE WAY THORNLIE	Residential	111	102	106	5	0	36	29	35	1	0
1147 2 KIDMAN CT THORNLIE	Residential	117	105	106	11	0	43	35	35	8	0
1168 82 GREENWAY AV THORNLIE	Residential	117	105	106	11	0	43	35	35	8	0
1176 76 PARTRIDGE WAY THORNLIE	Residential	117	104	106	11	0	44	33	35	9	0
1177 78 GREENWAY AV THORNLIE	Residential	122	108	106	16	0	50	40	35	15	0
1181 76 PARTRIDGE WAY THORNLIE	Residential	116	103	106	10	0	42	32	35	7	0
1184 80 GREENWAY AV THORNUE	Residential	114 118	104	106 106	8 12	0	40 45	33 34	35 35	5 10	0
1194 78 PARTRIDGE WAY THORNLIE 1200 78 GREENWAY AV THORNLIE	Residential Residential	116	105	106	10	0	43	34	35	7	0
1200 78 GREENWAY AV THORNLIE 1207 80 PARTRIDGE WAY THORNLIE	Residential	116	103	106	10	0	42	32	35	7	0
1209 76 GREENWAY AV THORNLIE	Residential	120	106	106	14	0	47	38	35	12	0
1220 80 PARTRIDGE WAY THORNLIE	Residential	121	105	106	15	0	48	35	35	13	0
1221 82 PARTRIDGE WAY THORNLIE	Residential	114	103	106	8	0	40	31	35	5	0
1230 74 GREENWAY AV THORNLIE	Residential	117	105	106	11	0	44	36	35	9	0
1239 82 PARTRIDGE WAY THORNLIE	Residential	119	105	106	13	0	47	34	35	12	0
1246 84 PARTRIDGE WAY THORNLIE	Residential	114	103	106	8	0	40	31	35	5	0
1255 72 GREENWAY AV THORNLIE	Residential	115	104	106	9	0	41	34	35	6	0
1263 70 GREENWAY AV THORNLIE	Residential	119	106	106	13	0	47	38	35	12	0
1265 86 PARTRIDGE WAY THORNLIE	Residential	114	103	106	8	0	40	31	35	5	0
1283 88 PARTRIDGE WAY THORNLIE	Residential	114	103	106	8	0	40	31	35	5	0
1294 68 GREENWAY AV THORNLIE	Residential	116	105	106	10	0	42	34	35	7	0
1299 90 PARTRIDGE WAY THORNLIE	Residential	113	102	106	7	0	39	30	35	4	0
1305 66 GREENWAY AV THORNLIE	Residential	116	105	106	10	0	42	34	35	7	0
1309 90 PARTRIDGE WAY THORNLIE	Residential	121	105	106	15	0	49	35	35	14	0
1312 92 PARTRIDGE WAY THORNLIE	Residential	113	102	106	7	0	39	30	35	4	0
1319 92 PARTRIDGE WAY THORNLIE	Residential	118	104	106	12	0	45	34	35	10	0
1320 64 GREENWAY AV THORNLIE	Residential	114	104	106	8	0	40	33	35	5	0
1328 94 PARTRIDGE WAY THORNLIE	Residential	114	103	106	8	0	40	31	35	5	0
1334 92 PARTRIDGE WAY THORNLIE	Residential	119	105	106	13	0	47	34	35	12	0
1339 94 PARTRIDGE WAY THORNLIE	Residential	119	104	106	13	0	46	34	35	11	0
1341 62 GREENWAY AV THORNUE	Residential	119	106	106	13	0	46	37	35	11	0
1350 60 GREENWAY AV THORNLIE	Residential	121	107	106	15	0	49 42	32	35 35	14	0
1352 96 PARTRIDGE WAY THORNLIE	Residential	116 111	103	106 106	10 5	0	35	28	35 35	7	0
1356 98 PARTRIDGE WAY THORNLIE 1360 60 GREENWAY AV THORNLIE	Residential	115	104	106	9	0	41	34	35	6	0
1300 00 GREENWAT AV ITUKNLIE	Residential	113	104	100	J	U	→ 1	J 4	JJ	U	U

ID # Street Address	Usage	GBV, L _{v,RMS,1s} – dB re 1 nm/s					GBN, L _{ASmax} – dB re 20 μPa					
		Existing Freiaht	Future T line	Limit	Margin	Change	Existing Freiaht	Future T line	Limit	Margin	Change	
1362 58 GREENWAY AV THORNLIE	Residential	125	109	106	19	0	54	43	35	19	0	
1374 98 PARTRIDGE WAY THORNLIE	Residential	114	103	106	8	0	40	31	35	5	0	
1380 58 GREENWAY AV THORNLIE	Residential	117	105	106	11	0	43	35	35	8	0	
1386 56 GREENWAY AV THORNLIE	Residential	124	109	106	18	0	52	42	35	17	0	
1389 100 PARTRIDGE WAY THORNLIE	Residential	114 116	103 105	106 106	8 10	0	40 42	31 35	35 35	5 7	0	
1403 56 GREENWAY AV THORNLIE 1406 54 GREENWAY AV THORNLIE	Residential	124	105	106	18	0	52	42	35	17	0	
1406 54 GREENWAY AV THORNLIE 1412 102 PARTRIDGE WAY THORNLIE	Residential Residential	115	103	106	9	0	41	31	35	6	0	
1413 52 GREENWAY AV THORNLIE	Residential	124	109	106	18	0	53	42	35	18	0	
1417 54 GREENWAY AV THORNLIE	Residential	117	105	106	11	0	44	36	35	9	0	
1429 104 PARTRIDGE WAY THORNLIE	Residential	114	103	106	8	0	40	31	35	5	0	
1435 102 PARTRIDGE WAY THORNLIE	Residential	121	105	106	15	0	48	35	35	13	0	
1441 52 GREENWAY AV THORNLIE	Residential	114	104	106	8	0	40	33	35	5	0	
1452 106 PARTRIDGE WAY THORNLIE	Residential	120	105	106	14	0	47	35	35	12	0	
1461 50 GREENWAY AV THORNLIE	Residential	117	105	106	11	0	44	36	35	9	0	
1469 108 PARTRIDGE WAY THORNLIE	Residential	116	104	106	10	0	43	32	35	8	0	
1476 48 GREENWAY AV THORNLIE	Residential	118	106	106	12	0	45	36	35	10	0	
1482 110 PARTRIDGE WAY THORNLIE	Residential	115	103	106	9	0	40	31	35	5	0	
1487 108 PARTRIDGE WAY THORNLIE	Residential	121	105	106	15	0	48	35	35	13	0	
1492 46 GREENWAY AV THORNLIE	Residential	115	104	106	9	0	41	34	35	6	0	
1501 112 PARTRIDGE WAY THORNLIE	Residential	119	104	106	13	0	46	34	35	11	0	
1506 44 GREENWAY AV THORNLIE	Residential	115	104	106	9	0	41	34	35	6	0	
1508 42 GREENWAY AV THORNLIE	Residential	123	108	106	17	0	52	41	35	17	0	
1519 114 PARTRIDGE WAY THORNLIE	Residential	117	104	106	11	0	44	33	35	9 7	0	
1520 42 GREENWAY AV THORNLIE	Residential	116 118	105 104	106 106	10 12	0	42 46	34 34	35 35	11	0	
1523 114 PARTRIDGE WAY THORNLIE 1533 116 PARTRIDGE WAY THORNLIE	Residential Residential	115	103	106	9	0	40	32	35	7	0	
1533 116 PARTRIDGE WAY THORNLIE 1535 40 GREENWAY AV THORNLIE	Residential	117	105	106	11	0	43	35	35	8	0	
1545 38 GREENWAY AV THORNLIE	Residential	116	105	106	10	0	43	35	35	8	0	
1546 116 PARTRIDGE WAY THORNLIE	Residential	120	105	106	14	0	48	35	35	13	0	
1547 118 PARTRIDGE WAY THORNLIE	Residential	116	103	106	10	0	42	32	35	7	0	
1548 36 GREENWAY AV THORNLIE	Residential	124	109	106	18	0	53	42	35	18	0	
1553 118 PARTRIDGE WAY THORNLIE	Residential	121	105	106	15	0	48	35	35	13	0	
1554 34 GREENWAY AV THORNLIE	Residential	124	109	106	18	0	53	42	35	18	0	
1558 120 PARTRIDGE WAY THORNLIE	Residential	116	103	106	10	0	42	32	35	7	0	
1560 36 GREENWAY AV THORNLIE	Residential	116	104	106	10	0	42	34	35	7	0	
1568 120 PARTRIDGE WAY THORNLIE	Residential	119	105	106	13	0	47	34	35	12	0	
1569 34 GREENWAY AV THORNLIE	Residential	117	105	106	11	0	44	36	35	9	0	
1572 32 GREENWAY AV THORNLIE	Residential	124	109	106	18	0	53	42	35	18	0	
1574 122 PARTRIDGE WAY THORNLIE	Residential	120	105	106	14	0	48	35	35	13	0	
1584 32 GREENWAY AV THORNLIE	Residential	117	105	106	11	0	43	35	35	8	0	
1587 124 PARTRIDGE WAY THORNLIE	Residential	117 116	104 105	106 106	11	0	43 43	33 35	35 35	8	0	
1603 30 GREENWAY AV THORNLIE	Residential	119	105	106	13	0	46	34	35	11	0	
1613 126 PARTRIDGE WAY THORNLIE 1615 126 PARTRIDGE WAY THORNLIE	Residential Residential	121	105	106	15	0	48	35	35	13	0	
1619 28 GREENWAY AV THORNLIE	Residential	117	105	106	11	0	44	36	35	9	0	
1622 130 PARTRIDGE WAY THORNLIE	Residential	111	101	106	5	0	36	28	35	1	0	
1626 24 GREENWAY AV THORNLIE	Residential	124	109	106	18	0	52	42	35	17	0	
1630 26 GREENWAY AV THORNLIE	Residential	116	105	106	10	0	43	35	35	8	0	
1632 130 PARTRIDGE WAY THORNLIE	Residential	118	104	106	12	0	46	34	35	11	0	
1633 128 PARTRIDGE WAY THORNLIE	Residential	118	104	106	12	0	46	34	35	11	0	
1636 116 CAMERON ST THORNLIE	Residential	111	102	106	5	0	36	29	35	1	0	
1643 22 GREENWAY AV THORNLIE	Residential	124	109	106	18	0	53	42	35	18	0	
1644 24 GREENWAY AV THORNLIE	Residential	115	104	106	9	0	41	34	35	6	0	
1649 118 CAMERON ST THORNLIE	Residential	119	104	106	13	0	46	34	35	11	0	
1651 22 GREENWAY AV THORNLIE	Residential	117	105	106	11	0	43	35	35	8	0	
1656 20 GREENWAY AV THORNLIE	Residential	122	107	106	16	0	50	40	35	15	0	
1661 20 GREENWAY AV THORNLIE	Residential	123	108	106	17	0	52	41	35	17	0	
1670 23 ELLIOT PL THORNLIE	Residential	124	109	106	18	0	53	42	35	18	0	
1671 18 GREENWAY AV THORNLIE	Residential	115	104	106	9	0	40	33	35	5	0	
1687 23 ELLIOT PL THORNLIE	Residential	122	108	106	16	0	50	40	35	15	0	
1689 16 GREENWAY AV THORNLIE	Residential	109	101	106	3	0	33	28	35	-2	0	

ID # Street Address	Usage	GBV, L _{v,RMS,1s} – dB re 1 nm/s					GBN, L _{ASmax} – dB re 20 μP					
		Existing Freiaht	Future T line	Limit	Margin	Change	Existing Freiaht	Future T line	Limit	Margin	Change	
1696 21 ELLIOT PL THORNLIE	Residential	113	103	106	7	0	38	32	35	3	0	
1705 19 ELLIOT PL THORNLIE	Residential	108	101	106	2	0	32	28	35	-3	0	
1717 32 ELLIOT PL THORNLIE	Residential	118	106	106	12	0	45	36	35	10	0	
1718 30 ELLIOT PL THORNLIE	Residential	118	106	106	12	0	45	36	35	10	0	
1728 30 ELLIOT PL THORNLIE	Residential	116	105	106	10	0	43	35	35	8	0	
1739 48 TARRADEE CCT THORNLIE	Residential	116	105	106	10	0	42	34	35	7	0	
1749 46 TARRADEE CCT THORNLIE	Residential	116	105	106	10	0	43	35	35	8	0	
1760 44 TARRADEE CCT THORNLIE	Residential	117	105	106	11	0	44	35	35	9	0	
1769 42 TARRADEE CCT THORNLIE	Residential	119	106	106	13	0	46	37	35	11	0	
1779 38 TARRADEE CCT THORNLIE	Residential	119	106	106	13	0	47	38	35	12	0	
1780 40 TARRADEE CCT THORNLIE	Residential	119	106	106	13	0	47	38	35	12	0	
1786 38 TARRADEE CCT THORNLIE	Residential	117	105	106	11	0	44	35	35	9	0	
1787 36 TARRADEE CCT THORNLIE	Residential	117	105	106	11	0	44	35	35	9	0	
1792 36 TARRADEE CCT THORNLIE	Residential	118	106	106	12	0	45	37	35	10	0	
1805 34 TARRADEE CCT THORNLIE	Residential	114	104	106	8	0	40	33	35	5	0	
1810 32 TARRADEE CCT THORNLIE	Residential	116	105	106	10	0	42	34	35	7	0	
1817 30 TARRADEE CCT THORNLIE	Residential	116	105	106	10	0	42	35	35	7	0	
1827 18 CARAKINE GR THORNLIE	Residential	116	105	106	10	0	43	35	35	8	0	
1835 16 CARAKINE GR THORNLIE	Residential	115	104	106	9	0	41	34	35	6	0	
1841 12 CARAKINE GR THORNLIE	Residential	120	107	106	14	0	48	39	35	13	0	
1843 14 CARAKINE GR THORNLIE	Residential	116	105	106	10	0	42	35	35	7	0	
1849 10 CARAKINE GR THORNLIE	Residential	121	107	106	15	0	49	39	35	14	0	
1852 12 CARAKINE GR THORNLIE	Residential	114	104	106	8	0	40	33	35	5	0	
1862 10 CARAKINE GR THORNLIE	Residential	114	104	106	8	0	40	33	35	5	0	
1868 8 CARAKINE GR THORNLIE	Residential	115	104	106	9	0	41	34	35	6	0	
1878 6 CARAKINE GR THORNLIE	Residential	115	104	106	9	0	41	34	35	6	0	
1884 4 CARAKINE GR THORNLIE	Residential	115	104	106	9	0	41	34	35	6	0	
1895 2 CARAKINE GR THORNLIE	Residential	114	104	106	8	0	40	33	35	5	0	
1901 1 NYANDI CT THORNLIE	Residential	119	106	106	13	0	47	38	35	12	0	
1919 1 NYANDI CT THORNLIE	Residential	115	104	106	9	0	41	34	35	6	0	
1930 5 NYANDI CT THORNLIE	Residential	120	107	106	14	0	48	39	35	13	0	
1931 3 NYANDI CT THORNLIE	Residential	114	104	106	8	0	40	33	35	5	0	
1950 5 NYANDI CT THORNLIE	Residential	115	104	106	9	0	41	33	35	6	0	
1951 9 NYANDI CT THORNLIE	Residential	121	107	106	15	0	49	39	35	14	0	
1952 7 NYANDI CT THORNLIE	Residential	121	107	106	15	0	49	39	35	14	0	
1959 7 NYANDI CT THORNLIE	Residential	116	105	106	10	0	43	35	35	8	0	
1974 9 NYANDI CT THORNLIE	Residential	115	104	106	9	0	41	34	35	6	0	
1986 11 NYANDI CT THORNLIE	Residential	115	104	106	9	0	41	33	35	6	0	
2001 13 NYANDI CT THORNLIE	Residential	113 114	103	106 106	7	0	38 40	32	35 35	3 5	0	
2012 15 NYANDI CT THORNLIE	Residential				8							
2027 17 NYANDI CT THORNLIE	Residential	114	104	106	8	0	40	33	35	5	0	
2044 19 NYANDI CT THORNLIE	Residential	115 116	104 105	106 106	9	0	41	34 35	35 35	6 8	0	
2051 21 NYANDI CT THORNLIE	Residential	119		106	13	0	46			11	0	
2057 23 NYANDI CT THORNLIE	Residential	115	106 104	106	9	0	40	37	35 35	6	0	
2064 23 NYANDI CT THORNLIE 2073 25 NYANDI CT THORNLIE	Residential	116	105	106	10	0	42	34	35	7	0	
	Residential Residential	117	105	106	11	0	43	35	35	8	0	
	Residential	119	106	106	13	0	47	38	35	12	0	
2083 29 NYANDI CT THORNLIE		118	105	106	12	0	44	36	35	9	0	
2090 31 NYANDI CT THORNLIE	Residential	121	107	106	15	0	48	39	35	13	0	
2101 33 NYANDI CT THORNLIE	Residential	120	107	106	14	0	48	39	35	13	0	
2110 35 NYANDI CT THORNLIE 2115 37 NYANDI CT THORNLIE	Residential Residential	125	107	106	19	0	53	43	35	18	0	
		123	109	106	18	0	53	43	35	18	0	
2125 37 NYANDI CT THORNLIE	Residential	124	109	106	14	0	48	38	35	13	0	
2141 39 NYANDI CT THORNLIE	Residential	124	107	106	18	0	53	43	35	18	0	
2150 41 NYANDI CT THORNLIE	Residential	124	109	106	14	0	48	39	35	13	0	
2159 43 NYANDI CT THORNLIE	Residential	108	101	106	2	0	31	27	35	-4	0	
2162 38 NYANDI CT THORNLIE	Residential	121	108	106	15	0	49	41	35	14	0	
2168 45 NYANDI CT THORNLIE	Residential	124	110	106	18	0	53	45	35	18	0	
2177 47 NYANDI CT THORNLIE	Residential	124	109	106	16	0	50	43	35	15	0	
2189 47 NYANDI CT THORNLIE	Residential	108	101	106	2	0	31	28	35	-4	0	
2195 44 NYANDI CT THORNLIE	Residential	110	102	106	4	0	34	30	35	- 4 -1	0	
2210 51 NYANDI CT THORNLIE	Residential	110	102	100	4	U	34	30	აა	-1	U	

ID # Street Address	Usage	GBV,	L _{v,RMS,}	_{1s} – d	B re 1	nm/s	GBN, L _{ASmax} – dB re 20 μl				
		Existing Freiaht	Future T line	Limit	Margin	Change	Existing Freiaht	Future T line	Limit	Margin	Change
2214 51 NYANDI CT THORNLIE	Residential	108	102	106	2	0	32	29	35	-3	0
2347 58 TULLOCH WAY CANNING VALE	Industrial	125	111	118	7	0	54	46	55	-1	0
2348 60 TULLOCH WAY CANNING VALE	Industrial	125	111	118	7	0	54	46	55	-1	0
2359 58 TULLOCH WAY CANNING VALE	Industrial	125	110	118	7	0	54	44	55	-1	0
2360 56 TULLOCH WAY CANNING VALE	Industrial	125	110	118	7	0	54	44	55	-1	0
2372 56 TULLOCH WAY CANNING VALE	Industrial	125	109	118	7	0	54	43	55	-1	0
2374 54 TULLOCH WAY CANNING VALE	Industrial	125	109	118	7	0	54	43	55	-1	0
2375 54 TULLOCH WAY CANNING VALE	Industrial	125	109	118	7	0	54	43	55	-1	0
2376 54 TULLOCH WAY CANNING VALE	Industrial	125 125	109 109	118 118	7	0	54 54	43	55	-1 -1	0
2394 50 TULLOCH WAY CANNING VALE	Industrial	125	109	118	7	0	54	43	55 55	-1 -1	0
2395 54 TULLOCH WAY CANNING VALE 2396 54 TULLOCH WAY CANNING VALE	Industrial	125	109	118	7	0	54	43	55	-1 -1	0
2398 54 TULLOCH WAY CANNING VALE	Industrial	125	109	118	7	0	54	43	55	-1	0
2399 46 TULLOCH WAY CANNING VALE	Industrial	125	109	118	7	0	54	43	55	-1	0
2487 34 TULLOCH WAY CANNING VALE	Industrial	125	109	118	7	0	54	43	55	-1	0
2488 30 TULLOCH WAY CANNING VALE	Industrial	125	109	118	7	0	54	43	55	-1	0
2517 38 SORBONNE CR CANNING VALE	Industrial	119	105	118	1	0	46	34	55	-9	0
2536 42 SORBONNE CR CANNING VALE	Industrial	121	105	118	3	0	49	36	55	-6	0
2537 42 SORBONNE CR CANNING VALE	Industrial	121	105	118	3	0	49	36	55	-6	0
2548 26 TULLOCH WAY CANNING VALE	Industrial	125	109	118	7	0	54	43	55	-1	0
2550 16 TULLOCH WAY CANNING VALE	Industrial	125	109	118	7	0	54	43	55	-1	0
2556 46 SORBONNE CR CANNING VALE	Industrial	119	105	118	1	0	46	34	55	-9	0
2557 42 SORBONNE CR CANNING VALE	Industrial	119	105	118	1	0	46	34	55	-9	0
2558 42 SORBONNE CR CANNING VALE	Industrial	119	105	118	1	0	46	34	55	-9	0
2598 46 SORBONNE CR CANNING VALE	Industrial	120	105	118	2	0	47	35	55	-8	0
2662 26 HUGHES ST CANNING VALE	Residential	114	104	106	8	0	40	33	35	5	0
2670 26 HUGHES ST CANNING VALE	Residential	111	102	106	5	0	35	30	35	0	0
2672 24 HUGHES ST CANNING VALE	Residential	109	101	106	3	0	33	28	35	-2	0
2677 54 SORBONNE CR CANNING VALE	Industrial	119	105	118	1	0	46	34	55	-9	0
2680 4 MCLEAN RD CANNING VALE	Residential	113	103	106	7	0	38	32	35	3	0
2686 58 SORBONNE CR CANNING VALE	Industrial	120	105	118	2	0	47	35	55	-8	0
2688 6 MCLEAN RD CANNING VALE	Residential	113	103	106	7	0	39	32	35	4	0
2696 8 MCLEAN RD CANNING VALE	Residential	114	104	106	8	0	39	32	35	4	0
2703 10 MCLEAN RD CANNING VALE	Residential	113	103	106	7	0	38	32	35	3	0
2718 12 MCLEAN RD CANNING VALE	Residential	113	103	106	7	0	38	32	35	3	0
2726 14 MCLEAN RD CANNING VALE	Residential	113	103	106	7	0	38	32	35	3	0
2731 22 to 24 WITTENBERG DR CANNING VALE	Industrial	120	105	118	2	0	47	35	55	-8	0
2748 16 MCLEAN RD CANNING VALE	Residential	113	103	106	7	0	38	32	35	3	0
2765 18 MCLEAN RD CANNING VALE	Residential	113	103	106	7	0	38	32	35	3	0
2766 18 MCLEAN RD CANNING VALE	Residential	113	103	106	7	0	38	32	35	3	0
2775 18 MCLEAN RD CANNING VALE	Residential	113	103	106	7	0	38	32	35	3	0
2776 18 MCLEAN RD CANNING VALE	Residential	113	103	106	7	0	38	32	35	3	0
2866 24 MCLEAN RD CANNING VALE	Residential	113	103	106	7	0	38 39	32	35	3	0
2890 26 MCLEAN RD CANNING VALE	Residential	113 113	103	106 106	7	0	38	32 32	35 35	3	0
2924 28 MCLEAN RD CANNING VALE	Residential	113	103	106	7	0	38	32	35	3	0
2943 30 MCLEAN RD CANNING VALE 2970 32 MCLEAN RD CANNING VALE	Residential Residential	113	103	106	7	0	38	32	35	3	0
2976 32 MCLEAN RD CANNING VALE	Residential	108	101	106	2	0	32	28	35	-3	0
2987 34 MCLEAN RD CANNING VALE	Residential	113	103	106	7	0	38	32	35	3	0
3003 36 MCLEAN RD CANNING VALE	Residential	113	103	106	7	0	38	32	35	3	0
3017 38 MCLEAN RD CANNING VALE	Residential	112	103	106	6	0	37	31	35	2	0
3025 42 WITTENBERG DR CANNING VALE	Industrial	120	105	118	2	0	48	35	55	-7	0
3035 40 MCLEAN RD CANNING VALE	Residential	110	102	106	4	0	34	29	35	-1	0
3049 42 MCLEAN RD CANNING VALE	Residential	108	101	106	2	0	32	28	35	-3	0
3053 39 MCLEAN RD CANNING VALE	Residential	116	105	106	10	0	42	34	35	7	0
3061 50 to 52 WITTENBERG DR CANNING VALE	Industrial	120	105	118	2	0	47	35	55	-8	0
3068 41 MCLEAN RD CANNING VALE	Residential	114	104	106	8	0	40	33	35	5	0
3083 43 MCLEAN RD CANNING VALE	Residential	112	103	106	6	0	37	31	35	2	0
3084 12 DOWARN GRN CANNING VALE	Residential	116	105	106	10	0	43	35	35	8	0
3101 45 MCLEAN RD CANNING VALE	Residential	109	102	106	3	0	33	29	35	-2	0
3105 11 DOWARN GRN CANNING VALE	Residential	112	103	106	6	0	38	31	35	3	0
3112 47 MCLEAN RD CANNING VALE	Residential	108	101	106	2	0	32	28	35	-3	0
· · · · · · · · · · · · · · · · · · ·											

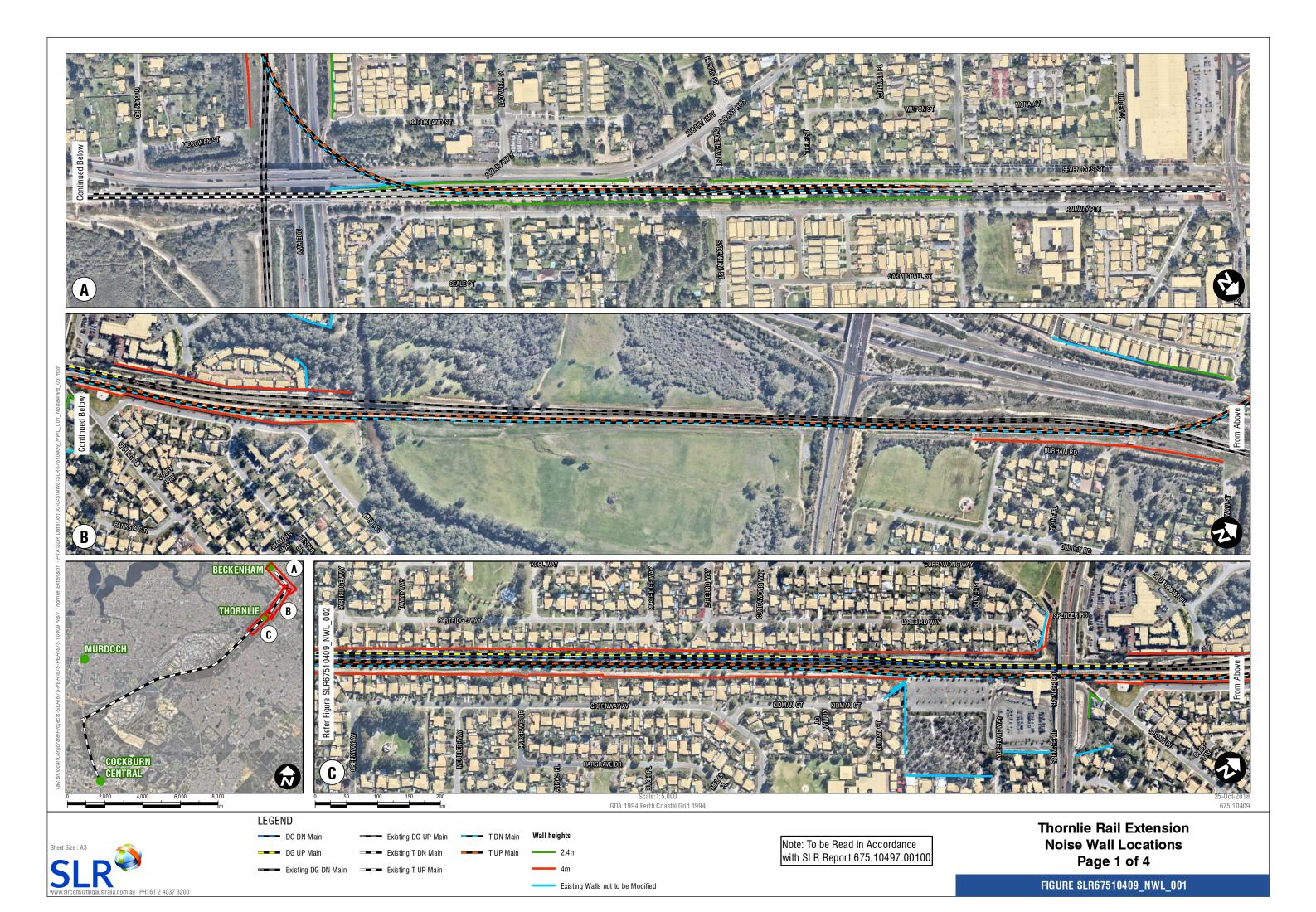
ID # Street Address	Usage	GBV, L _{v,RMS,1s} – dB re 1 nm/s					GBN, L _{ASmax} - dB re 20 μPa					
		Existing Freiaht	Future T line	Limit	Margin	Change	Existing Freiaht	Future T line	Limit	Margin	Change	
3113 9 DOWARN GRN CANNING VALE	Residential	112	103	106	6	0	37	31	35	2	0	
3121 6 DOWARN GRN CANNING VALE	Residential	116	105	106	10	0	42	35	35	7	0	
3129 7 DOWARN GRN CANNING VALE	Residential	110	102	106	4	0	34	29	35	-1	0	
3131 6 DOWARN GRN CANNING VALE	Residential	116	105	106	10	0	43	35	35	8	0	
3141 4 DOWARN GRN CANNING VALE	Residential	114 116	104 105	106 106	8	0	40 42	33 35	35 35	5 7	0	
3145 5 BARRABERRY RTT CANNING VALE	Residential	111	105	106	10 5	0	36	30	35	1	0	
3160 5 BARRABERRY RTT CANNING VALE 3168 7 BARRABERRY RTT CANNING VALE	Residential Residential	110	102	106	4	0	34	29	35	-1	0	
3174 9 BARRABERRY RTT CANNING VALE	Residential	110	102	106	4	0	34	29	35	-1	0	
3179 11 BARRABERRY RTT CANNING VALE	Residential	110	102	106	4	0	35	30	35	0	0	
3182 13 BARRABERRY RTT CANNING VALE	Residential	110	102	106	4	0	35	29	35	0	0	
3189 15 BARRABERRY RTT CANNING VALE	Residential	111	103	106	5	0	36	30	35	1	0	
3190 17 BARRABERRY RTT CANNING VALE	Residential	111	103	106	5	0	36	30	35	1	0	
3196 17 BARRABERRY RTT CANNING VALE	Residential	110	102	106	4	0	35	30	35	0	0	
3207 2 NICHOLSON CT CANNING VALE	Residential	111	102	106	5	0	36	30	35	1	0	
3220 4 NICHOLSON CT CANNING VALE	Residential	109	101	106	3	0	33	28	35	-2	0	
3272 27 LANSDOWNE ENT CANNING VALE	Residential	110	102	106	4	0	34	29	35	-1	0	
3281 29 LANSDOWNE ENT CANNING VALE	Residential	109	102	106	3	0	33	29	35	-2	0	
3286 31 LANSDOWNE ENT CANNING VALE	Residential	110	102	106	4	0	34	29	35	-1	0	
3289 33 LANSDOWNE ENT CANNING VALE	Residential	110	102	106	4	0	35	30	35	0	0	
3297 35 LANSDOWNE ENT CANNING VALE	Residential	110	102	106	4	0	35	30	35	0	0	
3305 37 LANSDOWNE ENT CANNING VALE	Residential	111	102	106	5	0	35	30	35	0	0	
3309 39 LANSDOWNE ENT CANNING VALE	Residential	109	102	106	3	0	34	29	35	-1	0	
3320 41 LANSDOWNE ENT CANNING VALE	Residential	109	102	106	3	0	34	29	35	-1 -2	0	
3330 43 LANSDOWNE ENT CANNING VALE	Residential	109 109	101 102	106 106	3	0	33 34	28 29	35 35	- <u>-</u> 2	0	
3336 45 LANSDOWNE ENT CANNING VALE 3344 53 LANSDOWNE ENT CANNING VALE	Residential Residential	111	102	106	5	0	36	31	35	1	0	
3344 53 LANSDOWNE ENT CANNING VALE 3345 55 LANSDOWNE ENT CANNING VALE	Residential	111	103	106	5	0	36	31	35	1	0	
3348 47 LANSDOWNE ENT CANNING VALE	Residential	109	101	106	3	0	33	28	35	-2	0	
3363 51 LANSDOWNE ENT CANNING VALE	Residential	109	101	106	3	0	33	28	35	-2	0	
3364 49 LANSDOWNE ENT CANNING VALE	Residential	109	101	106	3	0	33	28	35	-2	0	
3369 51 LANSDOWNE ENT CANNING VALE	Residential	109	102	106	3	0	33	29	35	-2	0	
3372 55 LANSDOWNE ENT CANNING VALE	Residential	111	102	106	5	0	36	30	35	1	0	
3375 53 LANSDOWNE ENT CANNING VALE	Residential	110	102	106	4	0	34	29	35	-1	0	
3389 57 LANSDOWNE ENT CANNING VALE	Residential	112	103	106	6	0	36	31	35	1	0	
3403 18 BROWALLIA CL CANNING VALE	Residential	111	102	106	5	0	36	30	35	1	0	
3406 59 LANSDOWNE ENT CANNING VALE	Residential	109	101	106	3	0	33	28	35	-2	0	
3407 57 LANSDOWNE ENT CANNING VALE	Residential	109	101	106	3	0	33	28	35	-2	0	
3416 16 BROWALLIA CL CANNING VALE	Residential	111	102	106	5	0	35	30	35	0	0	
3421 21 JUBAEA CT CANNING VALE	Residential	111	103	106	5	0	36	30	35	1	0	
3422 20 BROWALLIA CL CANNING VALE	Residential	108	101	106	2	0	32	28	35	-3	0	
3439 19 JUBAEA CT CANNING VALE	Residential	109	101	106	3	0	33	28	35	-2	0	
3445 28 JUBAEA CT CANNING VALE	Residential	111	102 103	106 106	5	0	36 36	30	35	1	0	
3455 9 MESA PL CANNING VALE	Residential Residential	111 110	103	106	5 4	0	34	29	35 35	-1	0	
3457 26 JUBAEA CT CANNING VALE 3469 7 MESA PL CANNING VALE	Residential	110	102	106	4	0	34	29	35	-1	0	
3477 2 MESA PL CANNING VALE	Residential	111	102	106	5	0	36	30	35	1	0	
3504 32 WOODHOUSE CCT CANNING VALE	Residential	109	102	106	3	0	34	29	35	-1	0	
3506 30 WOODHOUSE CCT CANNING VALE	Residential	111	103	106	5	0	36	30	35	1	0	
3513 28 WOODHOUSE CCT CANNING VALE	Residential	110	102	106	4	0	35	30	35	0	0	
3524 26 WOODHOUSE CCT CANNING VALE	Residential	109	102	106	3	0	33	29	35	-2	0	
3527 24 WOODHOUSE CCT CANNING VALE	Residential	110	102	106	4	0	34	29	35	-1	0	
3530 22 WOODHOUSE CCT CANNING VALE	Residential	111	102	106	5	0	36	30	35	1	0	
3541 18 WOODHOUSE CCT CANNING VALE	Residential	111	103	106	5	0	36	31	35	1	0	
3542 20 WOODHOUSE CCT CANNING VALE	Residential	109	102	106	3	0	34	29	35	-1	0	
3557 16 WOODHOUSE CCT CANNING VALE	Residential	110	102	106	4	0	34	29	35	-1	0	
3560 14 WOODHOUSE CCT CANNING VALE	Residential	110	102	106	4	0	34	29	35	-1	0	
3569 12 WOODHOUSE CCT CANNING VALE	Residential	110	102	106	4	0	34	29	35	-1	0	
3571 10 WOODHOUSE CCT CANNING VALE	Residential	111	102	106	5	0	35	30	35	0	0	
3577 8 WOODHOUSE CCT CANNING VALE	Residential	110	102	106	4	0	34	29	35	-1	0	
3584 6 WOODHOUSE CCT CANNING VALE	Residential	110	102	106	4	0	35	29	35	0	0	
3617 10 STEPPE CT CANNING VALE	Residential	110	102	106	4	0	34	29	35	-1	0	

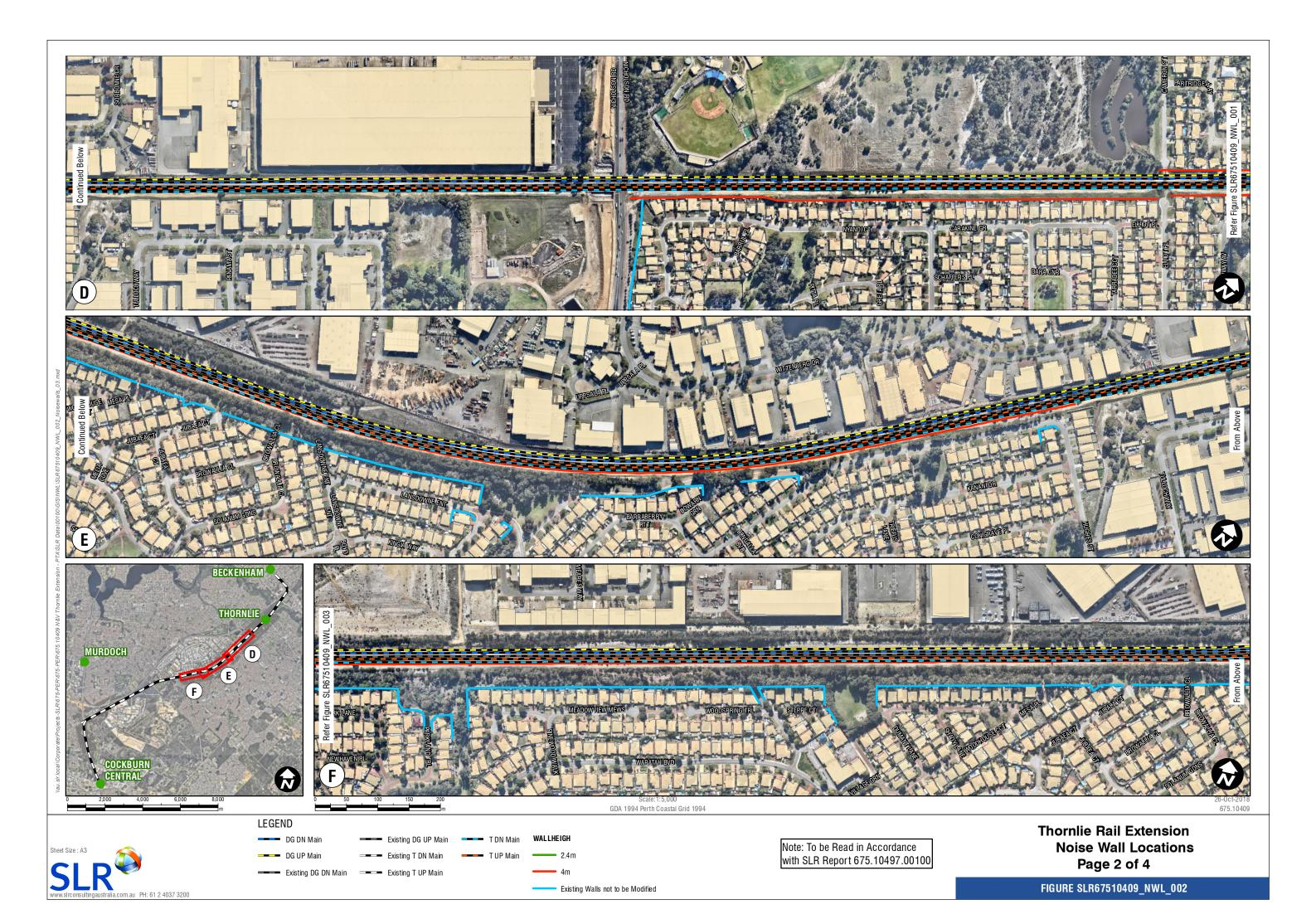
ID # Street Address	Usage	GBV, I	L _{v,RMS,1}	ıs – d	B re 1	nm/s	GBN, L _{ASmax} – dB re 20 μPa					
		Existing Freiaht	Future T line	Limit	Margin	Change	Existing Freiaht	Future T line	Limit	Margin	Change	
3624 8 STEPPE CT CANNING VALE	Residential	111	102	106	5	0	36	30	35	1	0	
3638 4 STEPPE CT CANNING VALE	Residential	111	102	106	5	0	36	30	35	1	0	
3639 6 STEPPE CT CANNING VALE	Residential	109	101	106	3	0	33	28	35	-2	0	
3640 4 STEPPE CT CANNING VALE	Residential	109	101	106	3	0	33	28	35	-2	0	
3647 5 WOODSPRING TRL CANNING VALE	Residential	110 109	102 101	106 106	3	0	35 33	30 28	35 35	-2	0	
3656 2 STEPPE CT CANNING VALE	Residential	109	101	106	3	0	33	28	35	-2 -2	0	
3657 4 STEPPE CT CANNING VALE 3675 7 WOODSPRING TRL CANNING VALE	Residential Residential	109	101	106	2	0	32	28	35	-3	0	
3677 9 WOODSPRING TRL CANNING VALE	Residential	109	101	106	3	0	33	28	35	-2	0	
3690 11 WOODSPRING TRL CANNING VALE	Residential	109	101	106	3	0	33	28	35	-2	0	
3694 13 WOODSPRING TRL CANNING VALE	Residential	109	102	106	3	0	34	29	35	-1	0	
3708 15 WOODSPRING TRL CANNING VALE	Residential	110	102	106	4	0	35	30	35	0	0	
3709 17 WOODSPRING TRL CANNING VALE	Residential	110	102	106	4	0	35	30	35	0	0	
3722 19 WOODSPRING TRL CANNING VALE	Residential	110	102	106	4	0	35	29	35	0	0	
3741 21 WOODSPRING TRL CANNING VALE	Residential	109	101	106	3	0	33	29	35	-2	0	
3754 22 MEADOWVIEW MEWS CANNING VALE	Residential	110	102	106	4	0	35	29	35	0	0	
3762 20 MEADOWVIEW MEWS CANNING VALE	Residential	110	102	106	4	0	34	29	35	-1	0	
3765 18 MEADOWVIEW MEWS CANNING VALE	Residential	110	102	106	4	0	35	29	35	0	0	
3780 16 MEADOWVIEW MEWS CANNING VALE	Residential	109	102	106	3	0	33	29	35	-2	0	
3801 14 MEADOWVIEW MEWS CANNING VALE	Residential	109	101	106	3	0	33	28	35	-2	0	
3802 12 MEADOWVIEW MEWS CANNING VALE	Residential	110	102	106	4	0	35	30	35	0	0	
3820 8 MEADOWVIEW MEWS CANNING VALE	Residential	111	102	106	5	0	36	30	35	1	0	
3823 10 MEADOWVIEW MEWS CANNING VALE	Residential	109	101	106	3	0	33	28	35	-2	0	
3834 6 MEADOWVIEW MEWS CANNING VALE	Residential	110	102	106	4	0	34	29	35	-1 0	0	
3843 4 MEADOWVIEW MEWS CANNING VALE	Residential	110 111	102 102	106 106	4	0	35 36	29 30	35	1	0	
3854 7 PINEWOOD WALK CANNING VALE	Residential	109	102	106	5 3	0	34	29	35 35	-1	0	
3859 5 PINEWOOD WALK CANNING VALE 3875 9 PINEWOOD WALK CANNING VALE	Residential Residential	110	102	106	4	0	34	29	35	-1	0	
3880 11 PINEWOOD WALK CANNING VALE	Residential	110	102	106	4	0	34	29	35	-1	0	
3894 13 PINEWOOD WALK CANNING VALE	Residential	109	102	106	3	0	34	29	35	-1	0	
3898 15 PINEWOOD WALK CANNING VALE	Residential	111	102	106	5	0	35	30	35	0	0	
3905 17 PINEWOOD WALK CANNING VALE	Residential	111	102	106	5	0	36	30	35	1	0	
3966 15 PARK LANE CANNING VALE	Residential	111	102	106	5	0	35	30	35	0	0	
3985 17 PARK LANE CANNING VALE	Residential	109	102	106	3	0	34	29	35	-1	0	
3988 19 PARK LANE CANNING VALE	Residential	110	102	106	4	0	35	30	35	0	0	
4003 21 PARK LANE CANNING VALE	Residential	109	101	106	3	0	33	28	35	-2	0	
4013 23 PARK LANE CANNING VALE	Residential	109	102	106	3	0	33	29	35	-2	0	
4014 25 PARK LANE CANNING VALE	Residential	110	102	106	4	0	34	29	35	-1	0	
4025 27 PARK LANE CANNING VALE	Residential	110	102	106	4	0	35	29	35	0	0	
4032 29 PARK LANE CANNING VALE	Residential	110	102	106	4	0	34	29	35	-1	0	
4037 31 PARK LANE CANNING VALE	Residential	110	102	106	4	0	35	30	35	0	0	
4041 33 PARK LANE CANNING VALE	Residential	111 111	102 102	106 106	5 5	0	36 36	30	35 35	1	0	
4046 37 PARK LANE CANNING VALE 4049 35 PARK LANE CANNING VALE	Residential Residential	110	102	106	4	0	35	29	35	0	0	
4063 38 PARK LANE CANNING VALE	Residential	111	102	106	5	0	36	30	35	1	0	
4083 61 FAIRFIELD GDNS CANNING VALE	Residential	111	102	106	5	0	36	30	35	1	0	
4110 59 FAIRFIELD GDNS CANNING VALE	Residential	108	101	106	2	0	31	27	35	-4	0	
4795 6 CLEMENTS PL JANDAKOT	Residential	109	102	106	3	0	33	29	35	-2	0	
4797 6 CLEMENTS PL JANDAKOT	Residential	108	101	106	2	0	31	27	35	-4	0	
4805 4 CLEMENTS PL JANDAKOT	Residential	108	101	106	2	0	32	28	35	-3	0	
4932 13 LAKES WAY JANDAKOT	Residential	112	103	106	6	0	37	31	35	2	0	
4953 21 TURTLE POINT COVE JANDAKOT	Residential	112	103	106	6	0	37	31	35	2	0	
4955 19 TURTLE POINT COVE JANDAKOT	Residential	114	104	106	8	0	40	33	35	5	0	
4960 17 TURTLE POINT COVE JANDAKOT	Residential	113	103	106	7	0	38	32	35	3	0	
4965 15 TURTLE POINT COVE JANDAKOT	Residential	113	103	106	7	0	38	32	35	3	0	
4967 13 TURTLE POINT COVE JANDAKOT	Residential	114	104	106	8	0	39	33	35	4	0	
4971 11 TURTLE POINT COVE JANDAKOT	Residential	113	103	106	7	0	38	32	35	3	0	
4972 9 TURTLE POINT COVE JANDAKOT	Residential	114	104	106	8	0	40	33	35	5	0	
4977 7 TURTLE POINT COVE JANDAKOT	Residential	114	104	106	8	0	39	33	35	4	0	
4979 5 TURTLE POINT COVE JANDAKOT	Residential	113	103	106	7	0	38	32	35	3	0	
4986 3 TURTLE POINT COVE JANDAKOT	Residential	113	104	106	7	0	39	33	35	4	0	
4991 97 GLEN IRIS DR JANDAKOT	Residential	113	104	106	7	0	39	34	35	4	0	


Page 10 of 10

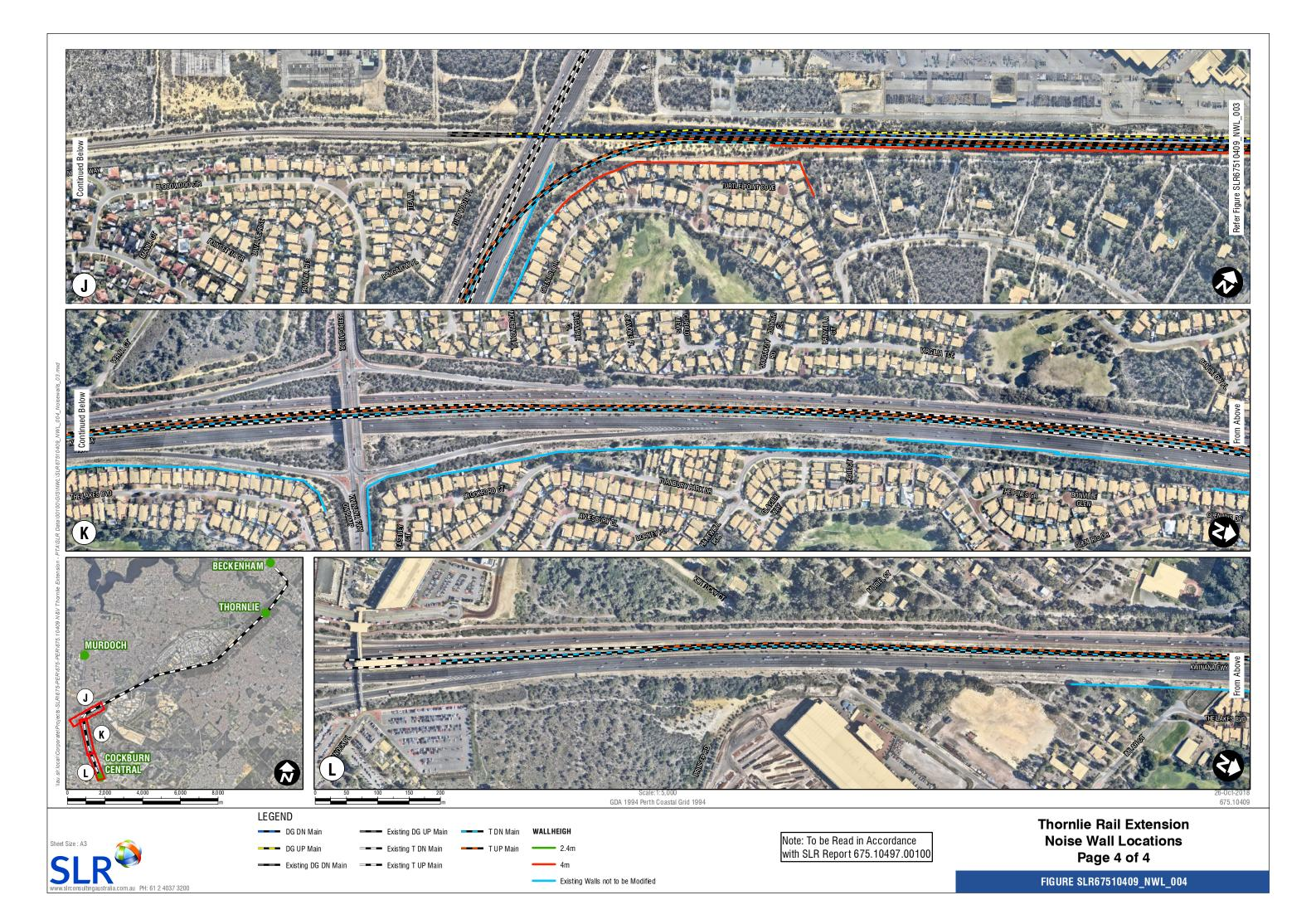
ID#	Street Address	Usage	GBV,	L _{v,RMS,}	ıs – d	B re 1	nm/s	GBN, L _{ASmax} – dB re 20 µl					
			Existing Freiaht	Future T line	Limit	Margin	Change	Existing Freiaht	Future T line	Limit	Margin	Change	
4999	99 GLEN IRIS DR JANDAKOT	Residential	113	106	106	7	0	38	36	35	3	0	
5008	101 GLEN IRIS DR JANDAKOT	Residential	112	105	106	6	0	36	36	35	1	0	
5017	103 GLEN IRIS DR JANDAKOT	Residential	110	105	106	4	0	34	36	35	1	2	
5018	105 GLEN IRIS DR JANDAKOT	Residential	110	105	106	4	0	34	36	35	1	2	
5046	21 TULIPWOOD PL SOUTH LAKE	Residential	114	98	106	8	0	39	22	35	4	0	
5047	19 TULIPWOOD PL SOUTH LAKE	Residential	113	97	106	7	0	39	21	35	4	0	
5052	17 TULIPWOOD PL SOUTH LAKE	Residential	113	97	106	7	0	39	20	35	4	0	
5057	15 TULIPWOOD PL SOUTH LAKE	Residential	110	96	106	4	0	34	18	35	-1	0	
5061	13 TULIPWOOD PL SOUTH LAKE	Residential	108	96	106	2	0	32	17	35	-3	0	

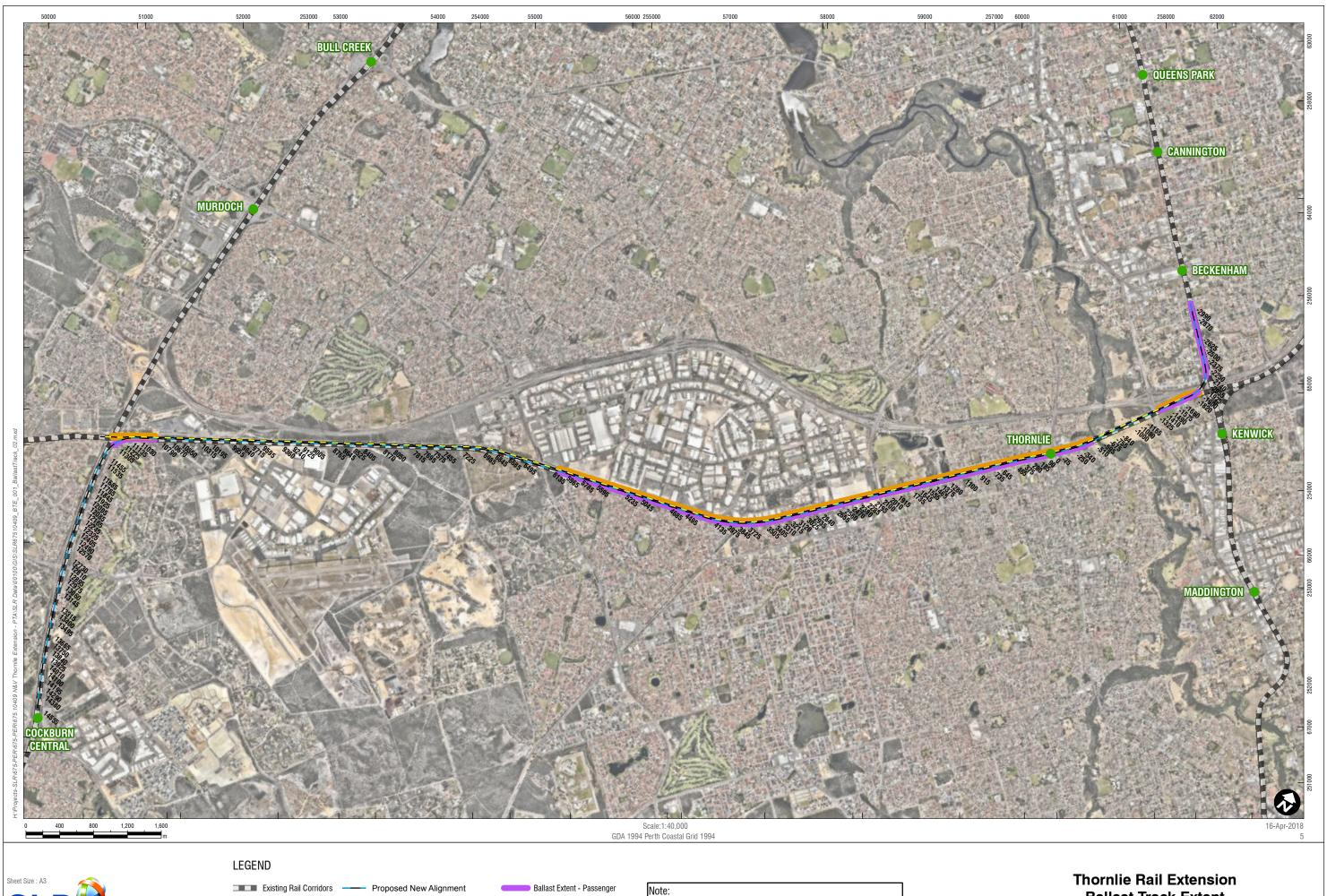
APPENDIX D - INDICATIVE NOISE AND VIBRATION CONTROLS











Existing Train Stations — Proposed New Freight Alignment Ballast Extent - Freight

To be read in conjunction with SLR Report 675.10409.00100.

Ballast Track Extent

SLR67510409_BTE_001