PLATES




Plate 1 Malaga wetland – Upland buffer



Plate 2 Malaga wetland – *Melaleuca* woodland



Plate 3 Malaga wetland - transition area



Malaga wetland - wetland heath



Plate 5 Lord Street wetland – wetland core and transition area



Plate 6

Lord Street wetland - wetland core and immediate surrounds




Plate 7 Lord Street wetland - wetland core



Condition of un-named 'wetland', Bullsbrook



Plate 9 Banksia woodland in the un-named 'wetland' in Bullsbrook



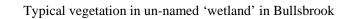




 Plate 11
 Gnangara Pine Plantation wetland – edge and wetland core



Plate 12 Gnangara Pine Plantation wetland – wetland heath



Plate 13 Gnangara Pine Plantation wetland – typical condition



Melaleuca Park wetland – Melaleuca woodland

Plate 14



Plate 15 Melaleuca Park wetland – wetland heath



Plate 16 Melaleuca Park wetland – wetland border and transition area (to what would become the *Banksia* woodland buffer)



Plate 17 Melaleuca Park wetland – typical condition



Plate 18 Melaleuca Park wetland – *Melaleuca* woodland/wetland heath transition